Cumberland Valley has long been known as a transportation hub. Intersected by the Great Road, the county has a long heritage of hospitality as taverns dotted the rolling farmland to accommodate early travelers.

In 1798, Carlisle, the county seat, had 24 taverns and a population of less than 2,000. Records show that at least 55 taverns have stood in Carlisle, scattered throughout the sixteen block area of old town. Only about 10 of these building still stand today.

Walnut Bottom Road, a 20-mile stretch of free road between Carlisle and Shippensburg, was very popular with freighters (wagoners) and drovers. Originally following an old Indian trail, this route was heavily traveled because it was not a toll road like the Great Road. By 1825, there were 15 taverns along this route.

Shippensburg, the oldest town in Cumberland County, was established by Edward Shippen in 1733 on the main road from Philadelphia to Pittsburgh. By 1820 it had a population of 1,410 with 13 taverns. By 1840, after the coming of the railroad in the late 1830s, that number dropped to eight. A toll booth for the Harrisburg/Chambersburg Turnpike stood near the intersection of Walnut Bottom Road and King Street (the Great Road as it passed through the town.)

The following taverns are owned by organizations that have public viewing hours or can be scheduled for tours:

Frankenberger Tavern - Tours available Saturdays 12-3pm May-October and during special events. Contact (717) 697-6088 or mechanicsburgmuseum.org for more information.

Dill's Tavern and Plantation - The Tavern is open during special events and tours can be scheduled. Contact (717) 502-1440 or dillstavern.org for more information.

Two Mile House - The Tavern is open during special events and tours can be scheduled for groups of 10 or more. Contact (717) 254-0766 or historicalsociety.com for more information.

• Widow Piper's Tavern - Tours are given the second Saturday of the month May-July and September-December 1-4 pm. For group tours contact (717) 532-5978.

Most of the taverns in this brochure are private residences. Please respect the privacy and property of these former taverns.


TAVERN TOUR WEST

Carlisle to Shippensburg



Two Mile House - 1189 Walnut Bottom Rd. Carlisle 17015 Also known as Sian of the Mermaid. The land was patented in 1793 by Ephraim Blaine. James Given built the current two-story stone

structure around 1820, previously it may have been a very simple structure, likely made of logs. He is listed with the tayern on the 1826 tax list, and continued to operate his tayern into the 1850s.



Mount Rock - 2799 Ritner Hiahway, Carlisle 17015 Mount Rock Tayern is the first surviving tavern building on the Great Road. This tavern was licensed as early as the 1740s. but not in the current building. It is believed to be the second oldest tayern in Cumberland

County. By 1833, the original stone tavern was gone and the current brick house stood in its place.



Dunlaps - 3301 Ritner Highway, Carlisle 17015 The original building included the three bays to the right.

Sign of the Indian King

2155 Ritner Highway, Shippensburg 17257 The original tavern contained two rooms on each floor with back-to-back corner fireplaces. John Stough took over the

tavern in 1813 and added the stone section on the left of the present building.



(16)

Sign of the Spread Eagle 427 E. King St, Shippensburg 17257 This two-story stone building was built about 1780.

Taverns of Cumberland County Pennsylvania: 1750-1840 is available for purchase at History On High - The Shop (address on back panel)



Widow Piper's Tavern - 352 E. King St, Shippensburg 17257 The structure was built in 1735 by Samuel Perry and was used as his family dwelling. In 1740 it was being used as a tavern

run by a widow, Janet Piper. Her 1750 license is the oldest surviving tavern license in the county records. In 1750, Cumberland County was formed and the tayern was used as a courthouse for one year, at which time the courthouse was moved to Carlisle. Later in 1819. the building again became a family dwelling until it was purchased in 1926 by the directors of the Beistle Company, and turned over to a non-profit organization in 1927.



Brewster's Tavern - Walnut Bottom Rd & Firehouse Rd. Walnut Bottom 17266 Also known as the Sign of the Union Flag and Parks Hotel. The original log building was

replaced with the current structure in 1855



Brick Tayern at Silver Hill 1777 Walnut Bottom Rd. Newville 17241 This two-story brick structure was built by Henry Snyder in 1824. It was used by

Confederate General Ewell in 1863



Plough and Sheaf of Wheat 1879 Walnut Bottom Rd. Newville 17241

The two-story stucco over stone building was a small 25 sq. ft. building when constructed. The only tavern keeper was Benjamin Smith who acquired the 45-acre property in 1803. He continued to operate the

tavern until about 1830.



Weakley's Tavern 2675 Walnut Bottom Rd.

Carlisle 17015 Also known as Brick Tavern and Pennsylvania Coat of

Arms, the Weakley house is significant architecturally and historically as the earliest extant brick tavern house in western Cumberland County. The house retains many of its original features and recently underwent extensive restoration. The oldest section of the house is the one and one-half story section on the west side.



Cumberland Hall 2408 Walnut Bottom Rd. Carlisle 17015 This two-story building was built by James Moore in



1788. The tayern remained in

business until 1885

81 CARLISIE (641) 76 (641) (74) 76 11 81 NEWVILLE (641) Boiling Springs W Old York Rd (641) NEWBURG SHIPPENSBURG (34) Find additional tayerns at (94) VisitCumberlandValley.com/tavernwest



TAVERN TOUR EAST Carlisle to Dillsburp



Sign of the Ship 41 W. Pomfret St, Carlisle 17013 This two-story brick structure was built before 1798.

Sign of the General Washington 2

S. Hanover St & W. Pomfret St. Carlisle 17013 Also known as Grayson's Hotel, The Carlisle Inn and Travellers' Rest, Mansion House Hotel, Old Mansion House and The Union Hotel. The original brick structure was built in 1798, and the current structure was in place by 1823.

3 Sign of the Rising Sun

1076 Harrisburg Pike, Carlisle 17013 The current building, the second on the site, was constructed about 1823

Green Tree Tavern (pictured on front) **4** 1107 Harrisburg Pike, Carlisle 17013 This surviving two-story brick structure was built c. 1803.



Frankenberger Tavern - 217 E. Main St, Mechanicsburg 17055 This log tavern was the first opened in what is now known as Mechanicsburg, and operated 1801-1809. The building was found within the walls of a dismantled building and moved to its current location.





8

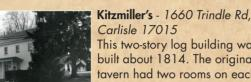
Paul's Tavern - 342 Old Stone House Rd. Carlisle 17015 This two-story log house was a tavern from 1822-1840.



Sign of the Unicorn - 1358 W. Trindle Rd, Carlisle 17015 This two-story stone building was built between 1810 and 1815. Much of the original interior is intact including a

moveable board wall on the second floor. By 1835 the frame addition was added.

floor



Carlisle 17015 This two-story log building was built about 1814. The original tavern had two rooms on each

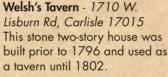
Unknown Tayern Name

S. Middlesex Rd & Trindle Rd. Carlisle 17015 No name has been found for

the tayern although it may have

been known by the name of the tavern keepers -Webbert's Tavern, Brown's Tavern or Reichert's Hotel.







1070 York Rd, Carlisle 17015 Built in two stages, the section to the right was originally one and one-half stories. An attached kitchen has been

removed. The section to the left of the front door was built around 1804.

Dill's Tavern and Plantation

227 N. Baltimore St, Dillsburg 17019 The earliest section dates from 1794, replacing an earlier log tavern on the site, built by John Dill. Leonard Eichelberger purchased the plantation in 1800 and added sections in 1800 and 1819.



Uncover 23 of the many **Cumberland Valley taverns** using this two-part tour.



For more self-guided tours go to VisitCumberlandValley.com/selfguided, or visit the



inside History on High - The Shop 33 W. High St, Carlisle, PA 17013 (888) 513.5130

Produced by:



CUMBERLAND AREA ECONOMIC DEVELOPMENT VISITORS BUREAU CORPORATION

Information & photos provided by:

Cumberland County Engaging HISTORICAL Sharing SOCIETY

historicalsociety.com

Self-guided Tours



TAVERN TOURS CARLISLE TO SHIPPENSBURG & CARLISLE TO DILLSBURG



VisitCumberlandValley.com/tavernwest VisitCumberlandValley.com/taverneast



