



Prairie Corridor on

The Prairie Corridor on Haines Branch is a tallgrass

and will link two of Lincoln and Lancaster County's

Creek from the Pioneers Park Nature Center, to the

Conestoga Lake State Recreation Area, extend down

Creek Prairie Audubon Center. When completed, it will

through the Village of Denton and on to the Spring

The Corridor will enhance economic development,

support environmental education and promote the

enhancement and preservation of one of Nebraska's

most valuable resources — tallgrass prairie. One of

the most vulnerable ecosystems in the United States,

less than 1 percent of tallgrass prairie remains. The

Branch of Salt Creek, with a crushed limestone trail

that allows users to traverse and explore the prairie

Approximately two-thirds of the priority area for the

destination areas that are being connected as part of

Prairie Corridor is conserved to date. This includes

Pioneers Park, Conestoga Lake State Recreation

Area and Spring Creek Prairie Audubon Center —

To learn more, visit **PrairieCorridor.org**

the project.

PRAIRIE

CORRIDOR

on Haines Branch

and connect to Lincoln's 134-mile trails network.

vision is of a tallgrass prairie corridor along the Haines

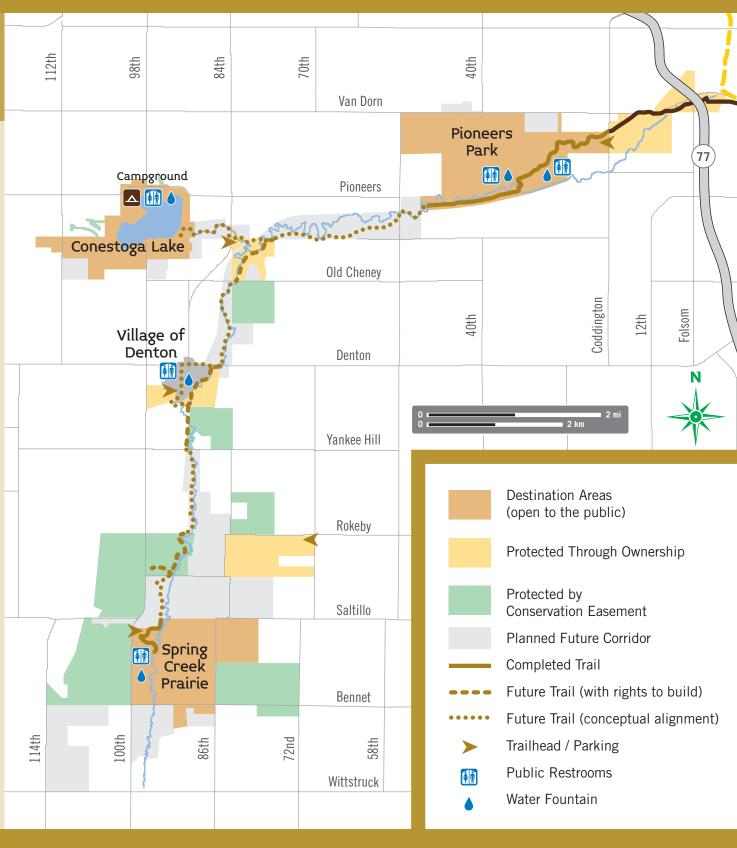
prairie passage and trail that will build on our

nationally recognized trail and greenway system

premier environmental resource and education centers. It will follow the Haines Branch of Salt

Haines Branch

provide a 20-mile round-trip ride.



Great Plains Trails Network

About the Network



The Great Plains Trails Network is dedicated to enhancing the lives of everyone who enjoys cycling, jogging, sightseeing, walking, and even horseback riding along the wide array of trails in and around Lincoln and Lancaster County. We grow and modernize the trails through your support and donations.

The Great Plains Trails Network strives to:

- » Secure funding for trails from public and private
- » Work cooperatively with governmental agencies.
- » Promote trails legislation.
- » Provide opportunities for citizens to learn more about trails, their value and appropriate use.

Recent accomplishments include:

- » Raising over \$900,000 for the Rock Island Jamaica North Trail Connector.
- » Organizing an annual Trail Trek event with over

the Prairie Corridor on Haines Branch.

- » Partnering with the City of Lincoln to implement
- Raising funds for other trail projects including the Wilderness Park Bridges and Jamaica North Trail.

GPTN Membership

Members are key to GPTN's success. We would love for you to get involved to help make an even better trail experience. There are five levels of membership.

All GPTN memberships include:

Quarterly newsletters with calendar of trails events, updates on trails news, and tips for trail users.

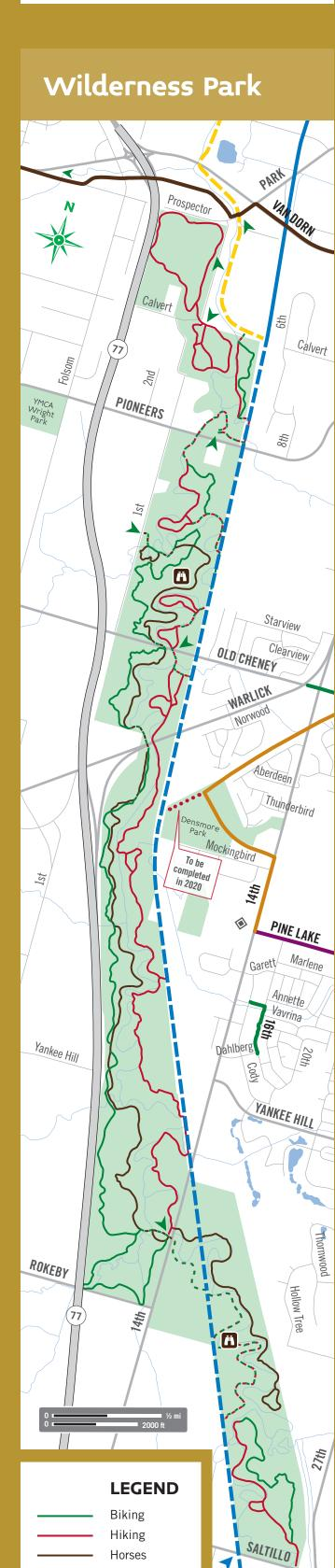
Annual membership dues are:

Standard	\$10.00
Trail Associate	\$20.00
Trail Sustainer	\$50.00
Trail Patron	\$100.00
Trail Benefactor	\$250.00

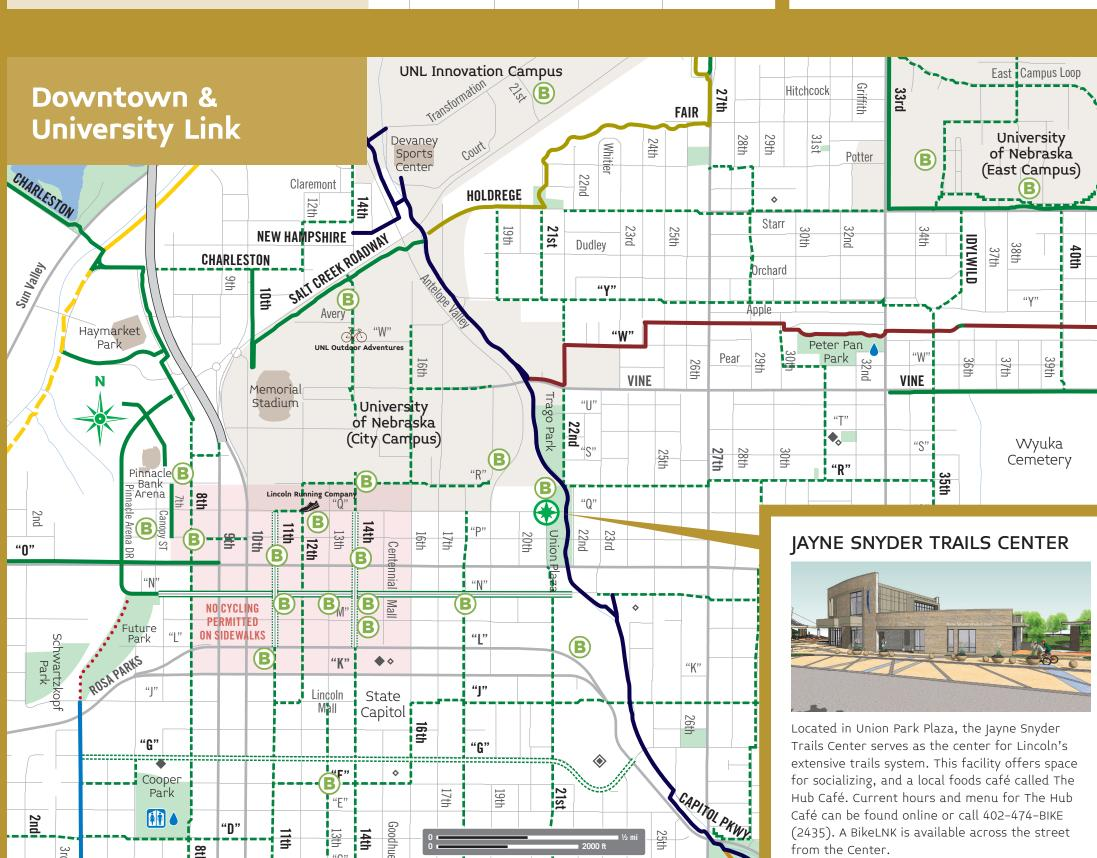
Join Online: GPTN.org

* Memberships in GPTN are not tax deductible. Donations to the Nebraska Trails Foundation to support construction of trails in Lincoln and Lancaster County are tax deductible.

On-road route (gravel road) to Lied Pedestrian Bridge



Bike & Hike

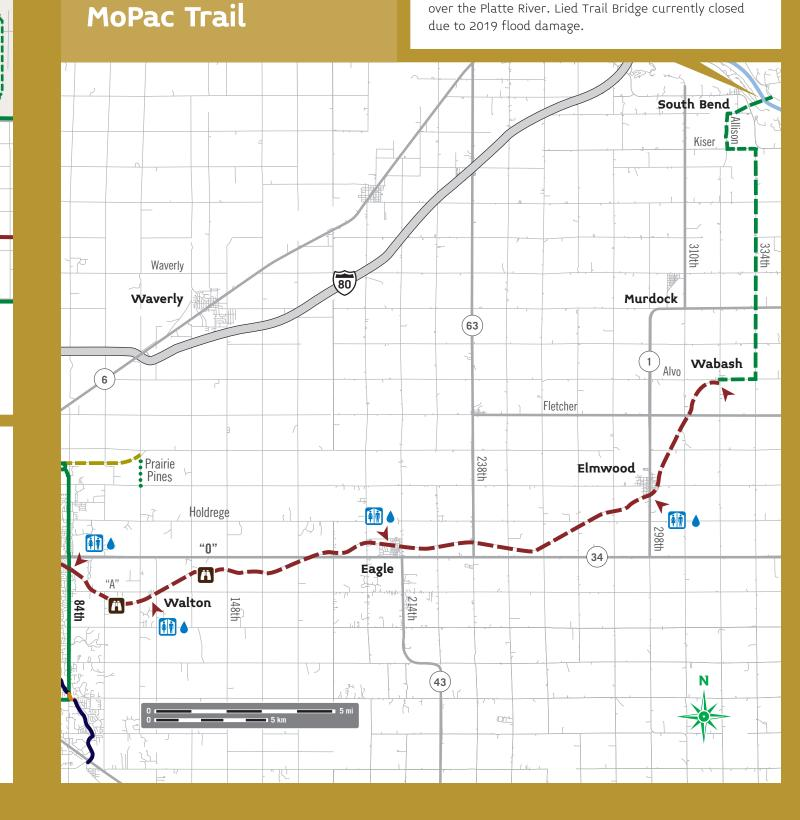


Jamaica North / Homestead Trail Oak Creek Trail Whether covered by a canopy of oak woodlands or traveling along a ridgeline with beautiful views, you'll find the 13 **Lincoln** Yankee Hill Road miles of the Oak Creek Trail, located 23 miles northwest of Lincoln between Valparaiso Rokeby and Brainard, invigorating and fun. Martell Sprague Hickman County Road A Princeton Hallam Road Firth Hallam Cortland Lincoln Brainard County Road 30 Pickrell The Chief Standing Bear Trail continues another (77)23 miles from Beatrice, NE to the Nebraska/ Kansas state line. At County Road B the state line, the Blue Valparaiso River Rail Trail continues another 12 miles to

Beatrice

Marysville, KS.

Resources





The City of Lincoln implemented a bike share program called BikeLNK in the spring of 2018. BikeLNK is automated self-service bicycle rental program for short trips. In addition to over 100 bikes in the fleet, there are also 5 electric pedal-assist bikes.

To use BikeLNK, visit one of the 21 stations on this map and use the kiosk instructions or your smartphone to access a bike. You will either need to be a member of the bike share program or there is an option to purchase a short-term membership to use the bike.

To learn more about BikeLNK, visit the link or QR code below:

https://bikelnk.bcycle.com/





Mary Jo & Greg Gillespie









PARTNERS



