
201 S Front St. • Marquette, MI 49855 906.228.7749





Recreation passport required for entry. Visit michigan.gov/dnr or call 517-284-7275 for more information.

View From Thomas Rock

along sandy beaches and rugged shorelines of Lake Superior. Explore a beautiful segment of the North Country Trail, a footpath that stretches from Vermont to North Dakota.

A 3,400 acre tract of public land located 7 miles northwest of Marquette featuring trails, beaches, scenic views and rustic cabins. Hike through timbered forests to the top of Hogback Mountain (elev. I220 ft.) or

Little Presque Isle Recreational Area

Follow a short, universally accessible interpretive trail for a lofty view of Big Bay and the Huron Mountains. On clear days you may even catch a glimpse of the Keweenaw Peninsula.

Thomas Rock

A drivable scenic lookout just minutes from downtown Marquette.

Mount Marquette

Waterfalls provide 365 days of adventure

trail connects Republic, Ishpeming, Negaunee,
Sof
Marquette and Harvey. Walk, bike, ski, ORV and
snowmobile along the paved/aggregate trail and visit
unee.

Jasper Knob


overlooking the city of Ishpeming.

A dazzling display of banded hematite and jasper

This 47-mile multi-use recreational and historical

Iron Ore Heritage Trail

Other Outdoor Attractions



region's geology.

The youngest rock type in Marquette County is Jacobsville Sandstone, which may have formed as recently as 600 million years ago. The redbrown sedimentary rock can be seen in the cliffs of Presque Isle Park and incorporated into the historic architecture of Marquette, Ishpeming and Negaunee.

570 million years ago. Volcanic eruptions, a prehistoric meteor, and earth's earliest life forms have all left traces in the

When you visit a waterfall in Marquette County, you are probably looking at rocks that are somewhere between 1.6 and 2.5 billion years old.

The bedrock of Marquette County dates from the Precambrian, which began with the formation of the earth about 4.6 billion years ago and ended about earth about 4.6 billion years ago and ended about

Dig a Little Deeper



The same ice sheet that carved out all five Great Lakes and Niagara Falls also shaped the ruggedly beautiful landscape and many waterfalls of Marquette County.

two miles of ice. As the glacier moved across the landscape, it gouged out valleys and left piles of debris elsewhere.

years ago to 11.7
thousand years
ago) much of North
America was covered
in a massive ice sheet.
The area that
is now Marquette
County was
sometimes buried
under more than

water to fall.

In Marquette County, glaciers also contributed to the process. During the Pleistocene (2.6 million

Table ice sheet

Waterfalls typically form where a stream passes over two different types of rock. The water erodes the softer rock more quickly, eventually creating a sharp enough drop in elevation for the

How It All Started

Accommodations

America's Best Value Inn • 906-249-1712 abvimarquette.com 1010 M-28 E, Marquette MI 49855

Best Western Plus Marquette Hotel & Suites • 906-331-1002 bestwestern.com

1200 Wilson St, Marquette, MI 49855

Big Bay Historical Thunder Bay Inn • 906-345-9220 bigbayinn.wordpress.com 400 Bensinger/550, Big Bay MI 49808

Big Bay Motel • 906-345-9444 bigbaymotel.com 96 Bensinger St, Big Bay MI 49808

The Birchy • 906-228-7538 thebirchy.com

2090 US-41 S, Marquette MI 49855 **Blueberry Ridge B&B •** 906-251-0219
blueberryridgebedandbreakfastmqt.com

Brentwood Motor Inn • 906-228-7494 brentwoodmqt.com 2603 US-41, Marguette, MI 49855

193 Oakridge Dr, Marquette MI 49855

Cedar Motor Inn • 906-228-2280 cedarmi.com

2523 US-41 W, Marquette MI 49855

Comfort Suites of Marquette • 906-228-0028 comfortsuitesmarquette.com 2463 US-41 W, Marquette MI 49855

Days Inn of Marquette • 906-225-1393 daysinnmarquette.com 2403 US-41 W, Marquette MI 49855

Econo Lodge Lakeview • 906-225-1305 choicehotels.com 2050 US-41 S, Marquette MI 49855

Explore: Marquette • 906-451-3023 exploremarquettemi.com 136 W Baraga Ave, Marquette, MI 49855

Fairfield Inn & Suites by Marriott • 9062732900 marriott.com 808 S. Lakeshore Blvd., Marquette, Michigan, 49855

Hampton Inn Marquette • 906-228-6001 marquettewaterfront.hamptoninn.com 461 S Lakeshore Blvd, Marquette MI 49855 Holiday Inn Express & Suites • 906-225-1300 igh.com

Holiday Inn of Marquette • 906-225-1351 holidayinn.com 1951 US-41 W, Marquette MI 49855

2472 US-41 W, Marquette MI 49855

Jasper Ridge Inn • 906-485-2378 jasperridgeinnbymagnuson.com 1000 River Parkway, Ishpeming MI 49849

Landmark Inn • 906-228-2580 thelandmarkinn.com 230 N Front Street, Marquette MI 49855

Magnuson Country Inn • 906-485-6345 magnusonhotels.com 850 US-41 W, Ishpeming MI 49849

Model Towne Inn • 906-346-7901 modeltowneinn.com 190 M-35, Gwinn MI 49841

MyPlace Hotel • 906-232-1111 myplacehotels.com/my-place-hotel-marquette-mi 2383 US-41 W, Marquette MI 49855

North Coast Place • 906-242-2950 northcoastplace.com 5057 US-41 S Marquette, MI 49855

Quality Inn • 906-228-8100 choicehotels.com 1275 US-41 W, Marquette MI 49855

Ramada of Marquette • 906-228-6000 ramadamarquette.com 412 W Washington St, Marquette MI 49855

Rippling River Resort • 906-273-2259 ripplingriverresort.com 4321 M-553, Marquette, MI 49855

Staybridge Suites • 906-225-9901 staybridgesuites.com/marquettemi 855 W Washington St, Marquette MI 49855

Superior Stay • 906-273-1800

marquettetallpinesmotel.com

superiorstayhotel.com

1301 N. Third St, Marquette MI 49855 **Tall Pines Motel and RV Sites** • 906-475-6608

Tower Vacation Homes • 906-346-7911

macasu.com/rentals/tower-vacation-homes 4430 Electra St., Gwinn MI 49841



1. Know Before You Go

Learn about the areas you plan to visit and prepare appropriately. Have a backup plan in case parking lots are full. Download maps on your phone or bring paper maps of where you are going.

2. Stick to Trails and Campsites

Walk and ride on designated trails to protect trailside plants. When trails are wet and muddy, walk through the puddles instead of around them to prevent trail widening.

3. Trash Your Trash

Bury human waste in a hole 6-8 inches deep and 70 big steps from water, camp, and trails. Put litter–even crumbs, peels, and cores–in garbage bags and carry it home. Bag and pack out your pet's waste to the closest garbage can.

4. Leave What You Find

Protect nature and reduce the spread of invasive species by brushing off boots and bike tires. Leave plants, rocks, and other natural items as you find them.



5. Be Careful with Fire

Be sure it's permitted and safe to build a fire in the area you're visiting. Use only existing fire rings. Help prevent wildfires by keeping fires small and burning all wood to ash. Dowse your fire with water so it is cool to the touch before you leave.

6. Keep Wildlife Wild

Observe wildlife from a distance and never approach or follow them. Protect wildlife by securely storing your meals and trash, and never feeding them.


7. Share Our Trails and Manage Your Pets

Be courteous by yielding to other users on the trail.

Keep pets leashed and under control. Keeping your
pet leashed protects your pet and wildlife, and ensures
everyone has a good time.









3-25



- Head west on W Washington St toward N 4th St (1.145 ft).
- Turn right onto **N 4th St** which becomes **Presque Isle Ave** (1. 4 mi).
- Turn left onto Wright St (2.29 mi).
- Park on the right side of **Wright St**, walk over the bridge and up a short path to the falls under the aqueduct (450 ft).



- Head West on Washington St (1.3 mi).
- Turn South onto McClellan Ave/M-553 (2.37 mi).
- Park at NTN South Trails Trailhead before continuing down M-553 to a dirt road closed to motorized traffic (Mt Marquette Rd) heading West (.25 mi). Walk or bike 1.2 miles on Mt Marquette Rd.
- Turn South onto foot trail 200 ft to the falls.



- Head West on Washington St (1.3 mi).
- Turn left onto McClellan Ave/M-553 (2.37 mi).
- Park at NTN South Trails Trailhead before continuing down M-553 to a dirt road closed to motorized traffic (Mt Marquette Rd) heading West (.25 mi). Walk or bike 1.2 miles on Mt Marquette Rd.
- Turn South onto foot trail 200 ft to Morgan Creek Falls.
- From Morgan Creek Falls you can cross Morgan Creek above the falls and follow the trail upstream along the banks of the Carp River



- Head South on **Front St** (0.339 mi).
- At the traffic circle exit West on **US-41 N** (0.523 mi).
- At the next traffic circle, take the 3rd exit onto **Grove St** (2.21 mi).
- Turn left onto Co Rd 492 (4.33 mi).
- Turn left on **M-35 South** (8.16 mi).
- Park on the right side of M-35, the falls are a short trail hike west.

Be Safe

Caution! Waterfalls are almost always located in areas where foot traffic can be difficult to dangerous.

Falls often occur in steep areas of exposed rock. Moisture, algae, steep grades, and loose footing can make these places difficult to traverse for even the most experienced and agile hikers.

Please exercise extreme caution when traveling to and viewing these and other scenic areas. Access conditions and trails may change without notice.







- Travel west on **US41** (57mi). You'll cross the **Sturgeon River** and on your left you'll park at Canyon Falls Roadside Park.
- Follow the trail SW to the falls. (. 4 mi)





- Go South on Front St and stay on it as it turns into **US41** (16.6 mi).
- Turn left **M-94 E** (6.35 mi).
- Turn left Co Hwy 327 (2.32 mi).
- Co Hwy 327 turns right and becomes Laughing Whitefish Falls Rd (0. 429 mi).



- Head West on **W Washington St** (1,200 ft).
- Turn right onto **N 4th St** which becomes **Presque Isle Ave** (1.22 mi).
- Turn left onto **Hawley St**, which becomes **Big Bay Rd** (11 mi).
- You'll cross the Little Garlic River and go 1000 ft around the bend
- Turn left onto a forested dirt road (1.68 mi).
- Park where the North Country Trail crosses the road and take
- the trail leading North. Hike along the East and North bank of the river to the falls (.92 mi).



- Head West on **W Washington St** (1,200 ft).
- Turn right onto **N 4th St** which becomes **Presque Isle Ave** (1.22 mi).
- Turn left onto Hawley St (11 mi).
- Hawley becomes Big Bay Rd/Co Rd 550 (22.6 mi).
- Turn left onto **Co Rd 510** (2.6 mi).
- After 2.6 miles you'll turn left off the paved road onto the dirt
- portion of **County Road 510** which heads SE. (4.1 mi).
- Cross the **Yellow Dog River**. Park on the left and walk NE along the river to the falls (.35 mi). Return by the same route, or continue on 510 to see Big Pup Creek Falls, too.



• Head north on **North Front St** (0.925 mi).

and steep walk down and back up.

- Turn left onto **East Fair Ave** (761 ft). You'll see the Dome in front of you.
- At the traffic circle go right (north) on **Presque Isle Ave** (1 r • Turn left onto **Hawley St** which becomes **Big Bay Rd/Co Rd 550** (23 mi)
- Turn left onto **Co Rd 510** (2.6 mi) and go straight where it becomes
- **AAA Road**. (Don't make a hard left onto unpaved 510.)
- Stay on paved **AAA Road** (4.9 mi) then turn left on dirt **AAC Road**. • Look for small yellow or small wood signs "FALLS" at almost each turn.
- Go I.4 miles on **AAC Road** and then stay left at the intersection (Falls straight sign) through a clear cut area for .3 miles, turn right at fork heading south through the cut for .6 miles to a small parking area. Park at the sign



201 S Front St. • Marquette, MI 49855 906.228.7749