SOUTHERN MONO

A ROCK CREEK CANYON Pristine glacier-carved valley

Cascading from a high alpine valley in the John Muir Wilderness, Rock Creek Canyon offers 20 miles of a gorgeous creekside setting for year-round outdoor recreation. Rock Creek is famous for Little Lakes Valley, where a string

of high-elevation lakes are linked by hiking trails surrounded by 13,000-foot peaks. Summer activities in the canyon include hiking, fishing, boating, horseback riding and camping. At Tom's Place and along the canyon, you'll find year-round lodging, general stores and food services, with Rock Creek Lodge open for winter getaways, cross-country skiing and Adventure Dining. In autumn don't miss the shimmering fall colors which grace the canyon.









O CROWLEY LAKE AD McGEE CREEK CANYON World-famous trout fishing destination and a local favorite for wildflowers and fall color

Dominating the broad expanse of Long Valley, Crowley Lake is the focal point of the annual opening of fishing season in Mono County. The marina offers boat rentals, tackle, and

camping and RV sites. Surrounded by massive peaks, nearby McGee Creek Canyon is a favorite for camping, stream fishing, hiking, and horseback riding.



Creek Canyon a great place for photographers and nature lovers. Hike or ride horseback up the canyon to high alpine lakes and beaver ponds.





Q CONVICT LAKE Don't let the name deceive you

Convict Lake got its name from an incident in 1871, when inmates from a Nevada prison escaped here and battled their way out with a shootout. Today, visitors escape to Convict Lake for fishing, hiking, horseback riding, camping, and to enjoy fine dining (or to tie the knot!) at Convict Lake Restaurant.

MAMMOTH LAKES

MAMMOTH MOUNTAIN AM MAMMOTH LAKES


Nature, adventure and all the amenities

Bring a mammoth-sized appetite for year-round adventure. Known for legendary skiing and snowboarding, Mammoth is just as popular in summer, with excellent trout fishing, hiking, mountain biking, camping, horseback riding, and golf. Jazz, blues, and arts festivals fill the summer events schedule, along with athletic competitions and live theatre productions.



SIGHTSEEING in Mammoth Lakes





WINTER FUN June Mountain offers wide-open runs, excellent snow, and unforgettable views. June Lake also offers snowmobile and xc ski trails check out the Nordic track at Silver Meadow — a lit-up festive village, plu the annual Winter Festival & Triathlon. Kids 12 and under ski free at June Mountain, and year-round lodging is available for every style and budget

JUNE LAKE

JUNE LAKE LOOP MU JUNE MOUNTAIN SKI AREA Kids 12 and under ski and snowboard free!

The picturesque village of June Lake and the resorts along its scenic 16-mile loop (Hwy. 158) offer a range of year-round accommodations and amenities, with the relaxed atmosphere of a mountain hideaway. The Loop's four glistening lakes are renowned for fishing, and are stocked with trophy-size trout. Campgrounds, RV parks, paddleboats, horseback riding and hiking trails mean endless summer fun. Autumn brings a phenomenal display of colorful aspens along the Loop, and in winter June Mountain Ski Area is a family-friendly favorite.

CENTRALMONO

G LEE VININGSmall town, big views

The gateway to Mono Lake and Yosemite National Park, Lee Vining is located at the foot of the Sierra just 12 miles from Tioga Pass and the Park's east entrance. An ideal base camp for exploring the Mono Basin and nearby Yosemite, Lee Vining offers two visitor information centers, trading posts, restaurants, a market, service stations, and many lodging options, including nearby campgrounds

† ?

MONO LAKE An ancient inland sea and bird sanctuary

One of the oldest lakes in the western hemisphere, Mono Lake is hauntingly beautiful. The lake's most distinctive feature is its eerie tufa towers - mineral structures created when fresh-water springs bubble up through the lake's alkaline waters. This ancient inland sea plays host to millions of migrating birds that come to feed on its teeming populations

of alkali flies and tiny brine shrimp. A paradise for bird watchers and photographers, Mono Lake also offers interpretive hiking trails and is a peaceful haven for enjoying

多四个开创作

AREA VISITOR CENTER is a must-stop for incredible views of a free movie, and guided tours of the region. Located at the north nature in all its grandeur. end of Lee Vining. For more info call 760-647-3044.

THE MONO BASIN SCENIC



Q YOSEMITE M TIOGA PASS See Yosemite's jaw-dropping east side

Mono County is the east gateway to Yosemite National Park. From Lee Vining on US 395, Tioga Pass Road (Hwy. 120 West) winds just 12 miles up to Yosemite's east entrance and to one the Park's greatest wonders, Tuolumne Meadows. Many travelers choose this approach to Yosemite for the impressive views of the Eastern Sierra's escarpment, or because they are coming from Death Valley, the Grand Canyon, or Nevada. Note: Tioga Pass Road is open seasonally, usually from mid-May through mid-November.

(1) BENTON HOT SPRINGS Historic natural hot springs

Soak in natural hot springs that have been enjoyed by Benton visitors for centuries, first by native populations and then by stagecoach travelers in the late 1800s. Benton was once a silver mining town with 5,000 inhabitants. Today it's a tranquil oasis, and the Inn at Benton Hot Springs is the perfect spot to get away from it all and soak in soothing waters. The Historic Benton Springs Walking Tour map guide is available at the Inn for a nominal fee.

10 SADDLEBAG, LUNDY WIRGINIA LAKES Quintessential High Sierra alpine lakes

Saddlebag Lake is one of the area's most perfect alpine hiking, fishing and camping destinations, located just outside of Yosemite's east entrance. Lundy Lake, 11 miles north-west of Lee Vining, lies at the end of a serene canyon and is a popular spot for trout fishing. Hikers love the Lundy Canyon Trail for its views of waterfalls, beaver ponds, and fall colors display. Virginia Lakes, above Conway Summit, boasts access to eight alpine lakes, cabin rentals, campsites, boat rentals, and a café.

NORTHERN MONOY


BODIE GHOST TOWN The largest unrestored, best-preserved ghost town in the West

California's official gold mining ghost town, Bodie was once notorious as the wildest town of the gold rush era. With about 10,000 residents and over 60 saloons, Bodie produced more than \$35 million in gold and silver in its heyday, from 1877 to 1888. Now a State Historic Park, Bodie is the largest unrestored ghost town in the West – an authentic experience

Explore the museum, follow a self-guided tour, or wander the long-abandoned streets and peek into the windows of the general store, hotel, saloon, jail, barbershop, schoolhouse, church and many houses for a glimpse into life of a bygone era.



BODIE STATE HISTORIC



12 BRIDGEPORT Where time seems to stand still

Backed by the jagged spires of Sawtooth Ridge, Bridgeport is the center of a vast recreational playground – the gateway to numerous alpine canyons, peaks, lakes, streams, and hot springs. Nearby Twin Lakes hums with activity all summer, including fishing, boating, hiking, camping, and rock climbing. Robinson and Buckeye creeks are popular for fly fishing, and Green Creek is a more remote destination for camping, fishing, and hiking. Here, too, are the headwaters of the East Walker River which flows to Bridgeport Reservoir, both popular destinations for fishing and bird watching.

HISTORY BUFFS will enjoy exploring the Mono County to the historic Bridgeport second oldest courthouse in continuous use, dating back




13 WALKER, COLEVILLE INTOPAZ

A trio of towns along the wild and scenic Walker River

of towns warmly welcomes visitors to friendly Antelope Valley. The charming commun of Walker is proud of its art galleries, trading posts, retro roadside motels and cabins, ATV and off-road trails, horseback riding at two pack stations, and easy access to fishing along the Walker River. Coleville offers a pastoral ranchland setting, and Topaz Lake is known for its prizewinning trout, nine-month fishing season and water sports. Visitors can also try their luck at the casino, located just over the Nevada border overlooking Topaz Lake.

Northern Mono County's trio



AND SCENIC RIVER, the Walker River carries brown ainbow, and Lahonton trout hrough its winding bends and rocky troughs.



A LITTLE LAKES VALLEY: **ROCK CREEK CANYON**

Located at the top of Rock Creek Road, this relatively easy trail offers dramatic lake-after-lake views.

TAKE A TRAILS

KK

Easy to moderate. 5-10 miles round-trip. B MCGEE CREEK CANYON: **CROWLEY LAKE**

Famous for acres of wildflowers in July and rich fall color in October,

the trail winds steadily upwards to an active beaver pond which is a great place to stop for lunch. More ambitious hikers can continue further to either Steelhead Lake or Little and Big McGee lakes. Moderate. 8 miles, round-trip to the beaver pond.

C CRYSTAL LAKE TRAIL: MAMMOTH LAKES

A series of switchbacks up from Lake George offer exceptional views of Mammoth Lakes Basin. Stop at Crystal Lake or head

higher to Mammoth Crest. Moderate. 4-miles round-trip. D PARKER LAKE TRAIL: JUNE LAKE LOOP

From the north end of Hwy. 158 (June Lake Loop), take Parker Lake Road to the trailhead. After several switchbacks with views of Mono Lake, the trail levels out the rest of the way to the serene

TWENTY LAKES BASIN: TIOGA PASS

lake. Easy to moderate. 4 miles, round-trip.

On the east side of Tioga Pass (near Lee Vining), this stunning alpine loop trail linking numerous lakes is located on the north side of Saddlebag Lake. In summer months, if the resort is open, a boat taxi may be available to take hikers across the lake to the trailhead. Moderate. 4.2-mile loop (additional 2-3 miles round-trip if you hike from the parking area to the trailhead at the north end of

Saddlebag Lake). LUNDY CANYON TRAIL: LEE VINING One of the most highly regarded hikes in the Eastern Sierra for wildflowers, fall colors, waterfalls, and even a beaver dam, the

trailhead is at the end of Lundy Lake Road, off US 395, 7 miles north of Lee Vining. Moderate. 4-6 miles, round-trip.

G VIRGINIA LAKES TRAIL: BRIDGEPORT From Big Virginia Lake, the trail climbs steadily past an old mining cabin and several lakes, finally arriving at Summit Pass with panoramic views. Strenuous. 10 miles, round-trip.

H LEAVITT MEADOWS TRAIL: WALKER

Just off Sonora Pass Road/Hwy. 108, the Leavitt Meadows trail to Lane, Roosevelt and Secret lakes follows the winding West Walker River. Perfect for families. Easy to moderate. 7 miles round-trip.




MONO COUNTY ECONOMIC DEVELOPMENT, TOURISM AND FILM COMMISSION P.O. BOX 603 MAMMOTH LAKES, CA 93546

EASTERN SIERRA MONO COUNTY TOURISM

VISIT F

MONOCOUNTY.ORG 800-845-7922 EASTERN SIERRA





MONOCOUNTY.ORG \$ 800-845-7922