Solinos ART DECO & moderne

a wealth of architecture



ART DECO ARCHITECTURE

Streamlined shapes, shimmering ornaments, zigzags & ziggurats, the spirit of the jazz age symbolized everything that was exotic & progressive about the new century. Deco's emphasis on geometric and organic patterns drew its inspiration from modern art isms such as French Cubism, Russian Constructivism and Italian Futurism. Its more functional forms came from the German Bauhaus movement (site 38), and much of its exoticism came from the Ballet Russe and it's stage sets.

It represented a revolt against the historicism and picturesqueness of architectural conventions--looking for a new vocabulary to express the modern "scientific" age by creating a more logical relationship between design and new building materials.

Salinas started the decade of the 1930's with a bang in the form of an Art Deco bank (21). The building is not only the tallest commercial structure in town, but also the jazziest with its chevron shaped terracotta surface tiles. Perhaps Art Deco attained its most exuberant expression in the blatant populism of movie houses of which Salinas still has two (16 & 25). The show really does begin on the sidewalk.

The 1932 California National Guard Armory (6) employed both Art Deco and Art Moderne elements, initiating the use of the style in several important civic buildings including the National Register Monterey County Courthouse (3). Streamline Moderne emphasized the horizontal and movement through its "speed lines" and sensuous curves (12 & 37).

They are all here in Salinas, which may have the largest collection of Art Deco to Moderne buildings for a city of its size between San Francisco and Los Angeles.

Kent Seavey, Historian

SALINAS DURING THE GREAT DEPRESSION

Agriculture, Salinas's major industry, expanded greatly during the Depression, fueled by ideal soils and climate, and sustained by innovations such as irrigation systems developed for sugar beets. Carload shipments of lettuce went from a few dozen in 1922 to 26,650 in 1940. Agriculture brought considerable wealth to the Salinas Valley during the Depression.

Between 1930 and 1940, Salinas proper grew almost 13% from 10,263 to 11,586. But that doesn't tell the full story. Some 3,500 or more migrants arrived during this era, most taking up residence outside of Salinas in "Little Oklahoma," the Alisal district, where they weren't counted as part of the population of Salinas.

Gary S. Breschini, Ph.D. Monterey County Historical Society, Vice President

In 1924, Salinas had the highest per capita income of any city in the United States. During the produce seasons of the Great Depression, the volume of telephone and telegraph business originating in Salinas was greater than that of San Francisco.

In the heart of downtown Salinas, the intersection of Main St. and Gabilan St., every corner had a fine 2-story bank building. And those buildings are still there. The strength of our agricultural economy carried Salinas through the depression without severe hardship. Money was available for building and expansion, and Salinas benefited from the construction of many buildings by excellent architects.

Carol Robles, Historian

WELCOME TO SALINAS

This is the first brochure published by the Historic Resources Board of the City of Salinas. It's mainly of the Deco genre, but we've included a few sites listed on the National Register of Historic Places, just because we're so proud of them. Please enjoy the tour.

Mark Edwin Norris, Chair
















Federal Building, US Post Office lt: 1938 Style: WPA Moderne Side Wing Annexes Built: 1958 Architect: Louis A. Simon Architect: Jerome Kasavan Built: 1938

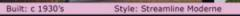


California National Guard Armory Built: 1933 Style: WPA Moderne Architect: Guy Koepp



Oldest continuously operating U.S.O., now Salinas Recreation Center Style: International Opened: December 9, 1942 Architect: Charles Butner or Major A.H. Griffin







Architect: Unknown



Built: c 1930-1945 Style: Art Deco with Egyptian Elements Architect: Unknown






















Built: c 1935 Style: A

Style: Art Deco Architect: Unknown































Architects: Jerome Kasavan Associates, Peter Kasavan, Project Manager Built: c 1945 Style: Streamline Designer: Walter Dorwin Teague



Built: c 1930-1945

Style: Art Deco with Fin

Architect: Unknown






National Register of Historic Places listed Old Jail (Monterey County) where Cesar Chavez was jailed for 3 weeks in 1970 Remodeled: 1955 Style: Unknown Architects: Butner, Holm & Waterman Style: Deco with Gothic Elements Architects: Reed & Cortlett Built: 1931



National Register of Historic Places, birthplace of John Steinbeck, Nobel Prize winning novelist Built: 1898 Style: Queen Anne Victorian Architect: Unknown



National Register of Historic Places listed home for B.V. Sargent who introduced the photograph as admissible evidence in court Built: 1896 Style: Modified Colonial Victorian Architect: William H. Weeks



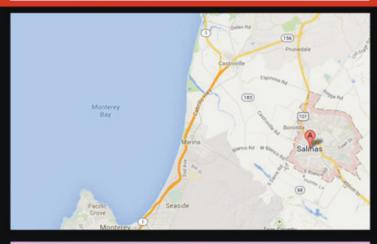
Built: 1942

Style: Perhaps "Oriental" Revival

Architect: Charles Butner



National Register of Historic Places listed Republic Café



Photoshop Editor: Carmen Plascencia; Photo Credits: Wellington Lee Collection, Jeffrey Becom, Belli Architectural Group, Salvador Muñoz, and Mark Edwin Norris

1	INDEX		
<u>Site</u>	<u>Location</u>	Description	
1	203 W. Alisal St.	Apartments	
2)*	238 Capitol St. (in back)	Apartments	
(3)	240 Church St.	County Courthouse	
(3)	123 W. Alisal St.	The Californian (newspaper)	
5	100 W. Alisal St.	U. S. Post Office	
6 (7)*	100 Howard St.	California National Guard Armory	
7*	231-235 Salinas St.	Rosita's building block	
8	320 Lincoln Ave.	Salinas Recreation Center/USO	
9	422 Church St.	Apartments	
10	117 Clay St.	YMCA	
11	618 Riker St., 202-204 Geil St.	Triplex	
12+	225 E. Acacia St.	Residence	
13	714 Pajaro St.	Residence	
14	110 John St.	Swenson & Silacci, Florist	
15)*	412 Soledad St.	Apartments	
16	363 S. Main St.	Cinema I (was El Rey Theater)	
17	344 S. Main St.	Beverly's Fabrics	
911111111111111111111111111111111111111	341 S. Main St.	Office	
19	313 S. Main St.	Offices	
20	307 S. Main St.	Offices	
21	301 S. Main St.	Rabobank	
22*	258 S. Main St.	Dudley's Restaurant	
23*	254 S. Main St.	Store	
(24)	248 S. Main St.	Store	
25	239 S. Main St.	Fox Theater	
26*	202 Monterey St.	Bakery Station	
27*	33 W. Market St.	Store	
28 29	343 W. Market St.	Store	
29	420 W. Market St.	Thor Electronics of California	
30* 31*	543 W. Market St.	Store	
31)*	815 W. Market St.	Food Bank for Monterey County	
32*	Martella St. at W. Lake St.	Vacant	
33	19 W. Gabilan St.	Greyhound Bus/dog logo	
34)	118 E. Gabilan St.	Maranatha/The Potter's House	
35*	210-216 Soledad St.	Courtyard Apartments	
36*	233 Monterey St.	Wise Music	
37	Main St. Railroad Overpass	Retaining Wall	
38+	1111 Abbott St.	Salinas Valley Wax Paper Co.	

NATIONAL REGISTER OF HISTORIC PLACES listed sites

Fremont Elementary School

Lavanderia

Residence

Market Cleaners

(50)142 W. Alisal St.Monterey County's Old Jail(51)132 Central Ave.The Steinbeck House(52)154 Central Ave.The Sargent House(53)37 Soledad St.The Republic Café

(54)*+ 940 N. Main Rodeo Grounds/Temporary Detention Center

* No photo included +Not located within map boundaries

1255 E. Market St.

730 E. Alisal St.

22 Midway Ave.

19 W. Market St.

WE HOPE YOU FOUND YOUR TOUR ENRICHING

The Historic Resources Board was created by the City of Salinas to protect historic resources and promote "heritage tourism." We hope this brochure does that and that it will nurture a pride of place.

We can't say we included the entire local *Deco* genre, although we tried to get the best and some of the rest. Please let us know of others as you find them; it's a kind of treasure hunt. And we welcome your feedback, so the future may help improve the past.

Please do not trespass on private property or disturb residents. The listing of any private property in this brochure does not give the user permission to enter the grounds or the building at any time.

This publication could not have been accomplished without the support of the City of Salinas (www.ci.salinas.ca.us 831.758.7206) and of the following partners in historic and cultural preservation;



The Alliance of Monterey Area Preservationists www.amap1.org

The Architectural Heritage Association of Monterey County (AHA!) 831.320.0498



The Historic Preservation Foundation of the Native Sons of the Golden West www.nsgw.org 1.800.337.1875

