WELCOME

Welcome to Greater Phoenix. America's sunniest destination.

What sets Phoenix apart from every other big city in the United States is its lush Sonoran Desert scenery. Phoenix is surrounded on all sides by mountains, and the sun shines during 85 percent of daylight hours.

Phoenix has more acreage of parks and preserves than any other major destination in the U.S., and visitors can explore all this glorious public land via hundreds of miles of trails.

If your most memorable travel experiences tend to occur outdoors, with the sun on your shoulders and dirt beneath your feet, then you're in the right place. This guide will help you choose trails that best suit you, and provide tips to help keep you prepared and safe.

Have a wonderful time on the trail.



SAFETY TIPS

Most of the mountain parks and preserves in Greater Phoenix are undeveloped Sonoran Desert areas. Hikers may encounter rocky terrain, rattlesnakes, bees and other hazards native to this ecosystem. These safety tips are crucial to read before embarking on a hike in the desert.

- Drink plenty of water. Bring at least 1 quart for short hikes, and 3-5 quarts for daylong hikes. When you've consumed half of your water, turn around.
- Make sure someone knows where you'll be hiking and when you expect to return.
- Hike with a friend. It's safer ... and more fun.
- During hot-weather months, hike in the early morning or near dusk. Full-sun temperatures can be up to 20 degrees higher than the "official" temperature.
- On the hottest summer days, consider whether it's safe to hike at all. Remember: Even if you are hydrated, you can still suffer from heat-related illness.
- Dogs are prohibited on City of Phoenix hiking trails when the temperature is 100 degrees or warmer.
- Wear appropriate footwear, preferably hiking boots or closed-toe trail shoes. Leave the sandals at home.
- Wear light-colored, comfortable clothing.
- Wear a hat and sunscreen (SPF 15 minimum).
- Bring a basic first-aid kit.
- Avoid putting your hands and feet anywhere you cannot see.
- Carry a cellphone at all times.

WHAT TO DO WHEN YOU NEED HELP

If you encounter an emergency on the trail, follow the "S.T.O.P." protocol: Stop, Think, Observe, Plan. In a crisis, it is important to remember your brain is your No. 1 survival tool.

- If you are lost or injured, do not panic.
- If you need help in an emergency, call 9-1-1.
- Know your location. Look for the nearest trail marker or any noticeable landmark, such as a bench, wash or tree.
- Identify the emergency situation. Be specific regarding the condition of an injured person.



TRAIL ETIQUETTE

Public lands are shared places, and many of Phoenix's trails attract heavy use. It's important to respect the environment and be mindful of fellow hikers.

- Always stay on designated trails. Phoenix city ordinances prohibit trailblazing.
- Use common sense and courtesy when sharing the trail with others. In general, bike riders vield to both hikers and horseback riders; hikers yield to horseback riders. Downhill hikers yield to uphill hikers.
- Announce your intentions and slow your pace when passing someone on the trails.
- Do not litter. Leave No Trace. Pack it in, pack it out.
- Take only photos, leave only footprints.
- Do not deface, destroy or remove plants, animals, rock art, historical markers or geological sites.
- Look and observe, BUT DO NOT TOUCH! Preserve petroglyphs/ pictographs by not touching them in any way. Even a small amount of the oils from hands can darken petroglyphs making them impossible to see.

Source: City of Phoenix Parks and Recreation







SEASONS

Mother Nature smiles on some cities more than others. Phoenix, obviously, is blessed in the sunshine department.

Phoenix basks in sunshine more than any other major metropolitan area in the U.S. – during 85 percent of its daylight hours. And the cliché that "it's a dry heat" rings true: Humidity levels are pleasantly low, even in

The bottom line: Any time is a good time to visit the Sonoran Desert.

WINTER

During the winter months Greater Phoenix enjoys blue skies and highs in the 60s and 70s. Winter nights in the desert can get chilly, though the temperature rarely dips below freezing.

SPRING

Phoenix's weather is consistently perfect during springtime. Daytime temperatures hover around 80 degrees, while evenings are comfortably cool. Spring is when hikers hit the trails to see blooming cactuses and wildflowers, and baseball fans flock to stadiums across the metro area for Cactus League Spring Training.

SUMMER

Summertime temps routinely reach triple digits, but a 100-degree day in the desert actually feels much more pleasant than an 85-degree day in a locale with heavy humidity. The best thing about summer in Phoenix: It's value season. Prices at resorts, hotels and golf courses plunge as much as 50 percent.

FALL

Autumn days in Phoenix are warm, sunny and exceedingly pleasant. It's a great time for recreational pursuits, off-season sunbathing and serious shopping. Nights can get cool, but patio dining and outdoor events are still comfortable.





ЬНоЕИIX

AVERAGE PHOENIX TEMPERATURES

HIGH

	(°F/°C)	(°F/°C)
January	67/19	44/7
February	71/22	48/9
March	76/24	52/11
April	85/29	58/14
May	94/34	67/19
June	104/40	76/24
July	106/41	82/28
August	104/40	81/27
September	99/37	75/24
October	88/31	63/17
November	75/24	50/10
December	67/19	44/7
Average	86/30	62/17



visitphoenix | wow.enix | o @visitphoenix |

visitphoenix | n visitphoenix

EXPERT PICKS

Greater Phoenix is similar in size to the state of Delaware, and its landscape gives rise to nine mountain chains. To help you choose among the region's innumerable trails, we asked professional guides from some of the city's top outfitters to share a few of their favorite hikes.

EASY

Lower Salt River Nature Trail, Phon D Sutton Recreation Area

This interpretive trial is great for families and birdwatchers. It skirts the Salt River's lush riparian zone and gives hikers plenty of opportunities to see wildlife (including wild horses).

Length: 2.3 miles (loop)

Waterfall Trail, White Tank Mountain Regional Park

This well–maintained trail on Phoenix's northwest flank takes hikers past an amazing display of ancient Hohokam petroglyphs en route to a seasonal waterfall—a rare site in a desert canyon.

Length: 2.0 miles (out and back)



© @drnaylin at Tom's Thumb Trail

MODERATE

Hidden Valley Loop via Morman Trail, South Mountain Park

This popular hike near downtown Phoenix offers views of the city and Camelback Mountain before looping through a sand-floored "hidden" basin and a rock tunnel called "Fat Man's Pass."

Length: 4.0 miles (out and back)

Butcher Jones Trail, Saguaro Lake

This trail winds along the shoreline of Saguaro Lake, passing through a mesquite bosque and several fishing coves.

Summer brings crowds to the lake, but is also the season for a post–hike swim.

Length: 5.0 miles (out and back)

CHALLENGING

Flatiron, Superstition Wilderness Area

This 4,800-foot peak is accessed via a steep, rocky ascent of Siphon Draw Trail. The rugged climb rewards hikers with one of the best 360-degree views in the region.

Length: 6.0 miles (out and back)

Tom's Thumb Trail, McDowell Sonoran Preserve

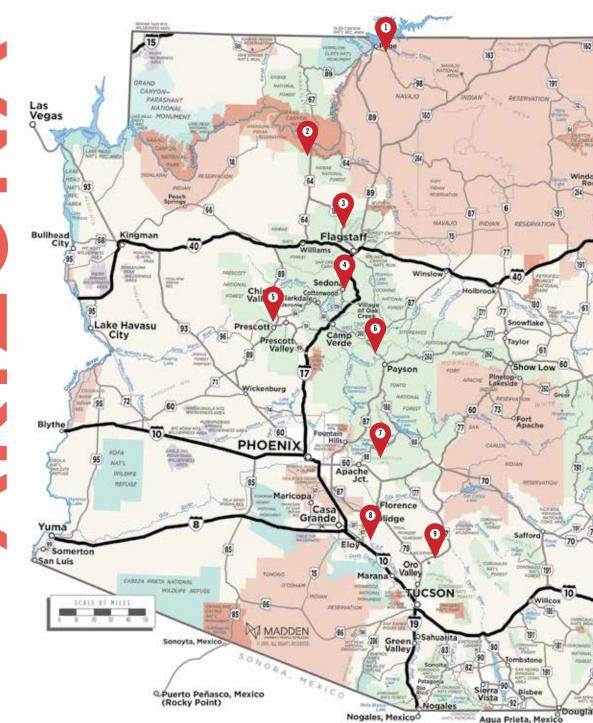
Tom's Thumb is an iconic landmark in the McDowell Mountains. The trail to it climbs steadily through a dramatic boulder field that's blanketed by wildflowers in spring. Length: 4.6 miles (out and back)

GUIDED TOURS

A great way to learn more about the human and natural history of Arizona's wild places is to take a guided hiking tour. Local outfitters offer on-trail excursions across the state, from day hikes in Phoenix to multiday trips to the bottom of the Grand Canyon.


360 Adventures 480-722-0360 <u>360-adventures.com</u>

Arizona Scenic Tours 800–724–1251 arizonascenictours.com REI Co-op Adventure Center–Arizona 866-455-1601 destinations.rei.com/arizona



MUST-SEE AZ

Phoenix is the jumping-off point to several hiking and sightseeing destinations across the Grand Canyon State.



Antelope Canyon, Page antelopecanyon.com



Grand Canyon National Park nps.gov/grca



Mount Humphreys, Flagsta fs.usda.gov/coconino



Devil's Bridge Trail No. 120, Sedona fs.usda.gov/coconino



Watson Lake, Prescott prescott-az.gov



azstateparks.com/tonto



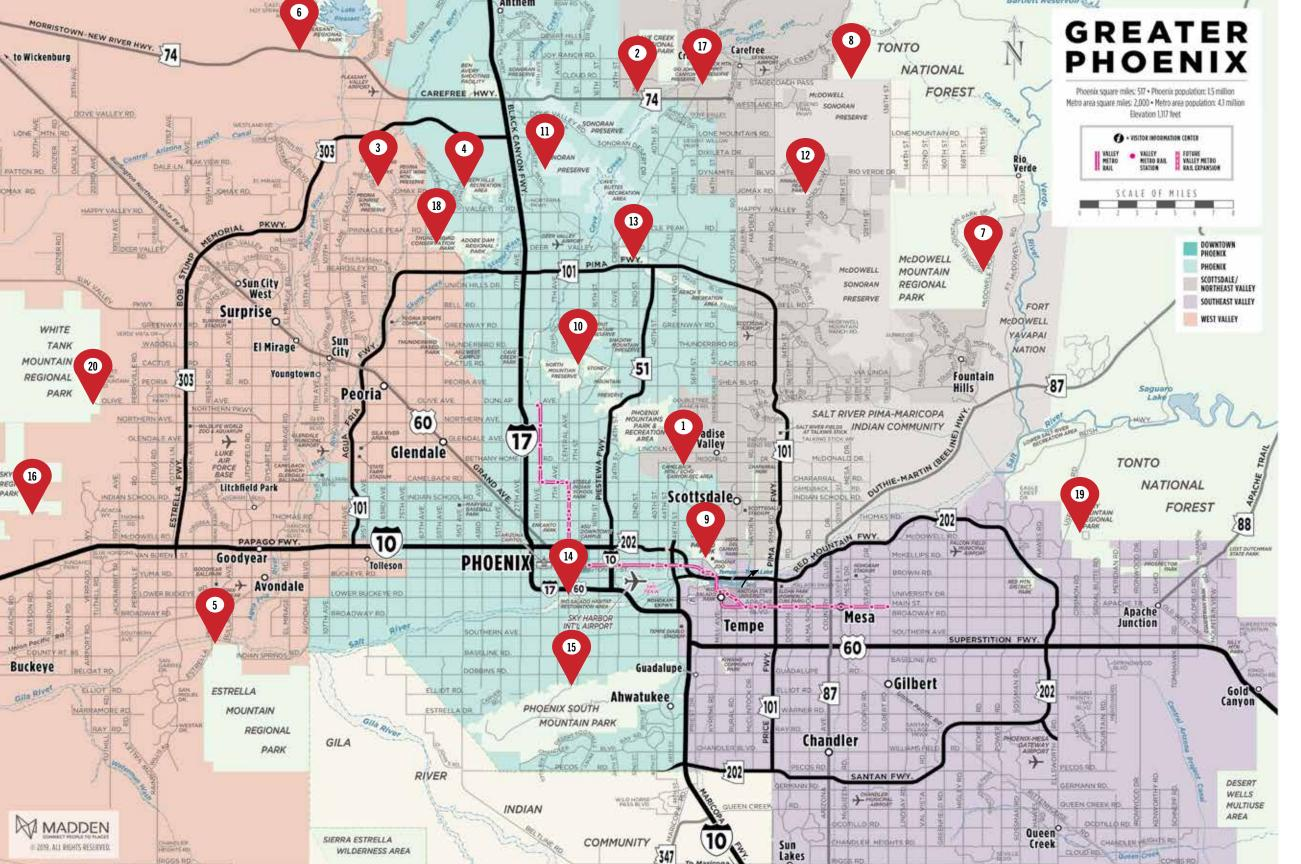
Siphon Draw Trail, Superstition Wilderness Area azstateparks.com/lost-dutchman




Picacho Peak, Tucson azstateparks.com/picacho



Mount Lemmon, Tucson fs.usda.gov/coronado

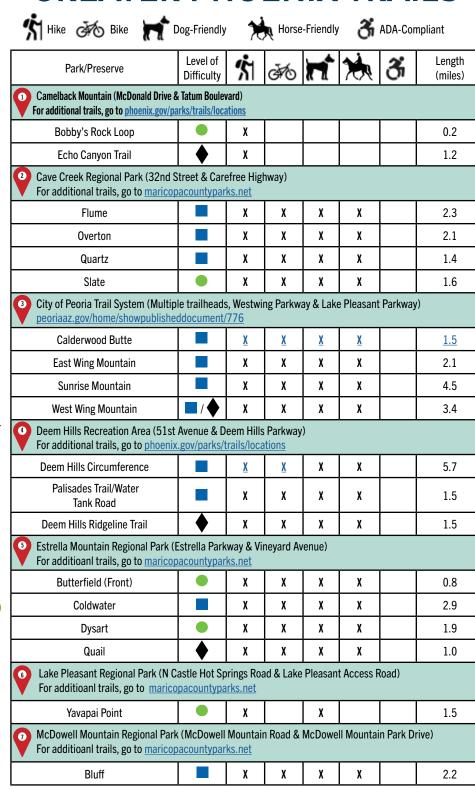








GREATER PHOENIX TRAILS



GREATER PHOENIX TRAILS

Park/Preserve	Level of Difficulty	₹.	₫\ 6	Ľ	×	35	Length (miles)	
Delsie		X	Х	Х	Х		2.5	
Escondido		X	Х	Х	Х		6.2	
Granite		X	Х	Х	Х		3.5	
Lariat		X	X	Х	X		1.5	
Pemberton	♦	X	Х	Х	X		15.3	
Scenic		X	Х	Х	Х		3.5	
Shallmo Wash	•	X	Х	Х	Х		1.7	
Stoneman Wash	•	X	Х	Х	Х		4.3	
Tonto Tank		X	Х	Х	Х		2.7	
Verde		X	Х	Х			1.2	
Wagner		X	Х	Х			1.1	
McDowell Sonoran Preserve (mul scottsdaleaz.gov/preserve/trail-m		ds see be	elow)					
Brown's Ranch Trailhead (N Alma School Rd. & Dynamite Blvd.)	• - ♦	Х	х	Х	х	х	see website for trails	
Fraesfield Trailhead (E Rio Verde Dr. & 132nd St.)	• - •	Х	х	Х	Х		see website for trails	
Gateway Trailhead (N Thompson Peak Pkwy. & E Bell Rd.)	- •	X	Х	Х	Х	х	see website for trails	
Granite Mountain Trailhead (E Lone Mountain Rd. & N 136th St.)	- •	X	Х	Х	Х		see website for trails	
Lost Dog Wash Trailhead (N 124th St. & E Via Linda)	• / •	X	х	х	Х		see website for trails	
Quartz Trailhead (N Thompson Peak Pkwy. & N Frank LLyod Wright Blvd.)	•	Х	Х	Х	Х		see website for trails	
Ringtail Trailhead (N 128th St. & E Cactus Rd.)	• / •	X	х	Х	Х		see website for trails	
Sunrise Trailhead (N 145th Way & E Wethersfield Rd.)	•	X	х	Х	Х		see website for trails	
Tom's Thumb Trailhead (Expert Pick) (N 128th St. & E Pinnacle Peak Rd.)	- •	X	х	Х	Х		see website for trails	
104th St./Bell Rd. Trailhead	•	X	Х	Х	Х		see website for trails	
Papago Park (Galvin Parkway & Va For additional trails, go to phoenix			tions					
Hole-in-the-Rock		Х		Х			0.2	
Elliot Ramada Loop		Х	Х	Х	Х	Х	2.7	

Park/Preserve	Level of Difficulty	*	ΦÓ		*	ð	Length (miles)
Galvin Bikeway		Х	Х	Х	Х		1.4
Crosscut		Х	Х	Х	Х	Х	1.4
Nature Trail		Х	Х	Х	Х		0.5
Phoenix Mountain Preserve (mult For additional trails, go to phoenix				sitor Cente	r 7th Stree	et & E Thur	derbird Road)
#1A Perl Charles Memorial	_ / �	Х	Х	Х	Х		4.8
#8 L.V. Yates Trail	O /	Х	Х	Х	Х		2.5
#8A Quartz Ridge		Х	Х	Х	Х		1.7
#60 Maxine Lakin Nature	O /	Х	Х	Х	Х		1.2
#100 Charles M. Christiansen Memorial)	Х	Х	Х	Х		10.7
#150 Lookout Mountain Summit	_/ •	Х		Х			0.6
#300 Summit (Piestewa Peak)	_/ ♦	Х					1.2
#302 Freedom	_/ �	Х	Х	Х	Х		3.7
#304 Nature	O /	Х	Х	Х	Х		1.5
#306 Shaw Butte	_/ _	Х	Х	Х	Х		4.0
#308 Lookout Mountain Circumference	_/ ◆	Х	Х	Х	Х		2.6
#312 Shadow Mountain Big Loop	_/ ♦	Х	Х	Х	Х		1.6
Phoenix Sonoran Preserve (Multip For additional trails, go to phoenix				Jomax Ro	ad & N N	orth Valle	y Parkway)
Ocotillo Trail (Northern Area)		Х	Х	Х	X		6.3
Ridgeback Trail (Northern Area)		Х	Х	Х	X		1.5
Sidewinder Trail (Northern Area)	_/ ♦	Х	Х	Х	X		7.0
Sonoran Paseo (Northern Area)		Х	Х	Х	Х		5.0
Bobcat Trail (Southern Area)		Х	Х	Х	Х		1.0
Desert Tortoise Trail (Southern Area)		Х	Х	Х	X		1.1
Dixie Mountain Loop (Southern Area)		Х	Х	Х	X		3.8
Union Peak Trail (Southern Area)	1	Х	X	Х	X		0.5
Pinnacle Peak Park (E Jomax Road scottsdaleaz.gov/parks/pinnacle-		School R	oad)				
Pinnacle Peak Trail	 / _	Х					1.8
Reach 11 Recreation Area (N Tatu For additional trails, go to <u>phoenix</u>				ation Roa	nd)		
Barrier Free Nature Trail		Х		Х		Х	.75

	<u>, </u>	F-697					T
Park/Preserve	Level of Difficulty	*	ΦÓ	T		ð	Length (miles)
Rio Salado Habitat Restoration Al For additional trails, go to phoeni				IE Centra	l Avenue &	& Watkin	s Street)
North Overbank Trail		Х	Х	Х	Х	Х	3.7
South Mountain (multiple trailher For additional trails, go to phoenics)				Central i	Avenue)		
Alta	I	Х	Х	Х	X		4.8
Bajada		Х	Х	Х	X		3.2
Beverly Canyon		Х	Х	Х	Х		1.5
Desert Classic		Х	Х	Х	Х		9.0
Geronimo		Х	Х	Х	Х		2.5
Hidden Valley (Expert Pick)	_/	Х	Х	Х	Х		0.5
Holbert	/ 🔷	Х	Х	Х	Х		2.9
Javelina Canyon	/ 🌢	Х	Х	Х	Х		1.7
Judith Tunell Accessible		Х		Х		Х	0.5
Judith Tunell Challenge		Х		Х		Х	0.5
Las Lomitas		Х	Х	Х	Х		1.2
Ma Ha Tauk	/ 🔷	Х	Х	Х	Х		1.5
Mormon	/ 🌢	Х	Х	Х	Х		1.1
National	/ 🌢	Х	Х	Х	Х		14.3
Pima East Loop		Х	Х	Х	Х		1.5
Pima West Loop		X	Х	Х	X		2.2
Pyramid	I	X	Х	Х	X		3.0
Ranger	I	Х	Х	Х	X		1.6
Telegraph Pass	I	Х	Х	Х	Х		1.5
Skyline Regional Park (I-10 and N For additional trails, go to <u>skyline</u>			ls/				
Lost Creek		Х	Х	Х	X		0.3
Mountain Wash		Х	Х	Х	X		1.1
Turnbuckle		Х	Х	Х	Х		3.0
Valley Vista	•	Х		Х			0.3
Watson Overlook		Х		Х			0.2
Spur Cross Ranch Conservation A For additional trails, go to marico			d & Spur (Cross Roa	nd)		
Dragonfly		Х		Х			2.6
Elephant Mountain	•	Х		Х	Х		2.0

Park/Preserve	Level of Difficulty	3	Ã		***	ði	Length (miles)
Metate		Х		Х			0.8
Spur Cross		Х	Х	Х	Х		5.2
Tortuga		Х		Х	Х		1.2
Thunderbird Conservation Park For additional trails, go to glence					irdPark.cf	<u>m</u>	
Coach Whip		Х	Х	Х	Х		5.0
Arrowhead Point	_/	Х	Х	Х	Х		1.5
Cholla Loop	_/ ♦	Х	Х	Х	Х		3.0
Sunrise	_/_	Х	Х	Х	Х		2.0
Desert Iguana		Х	Х	Х	Х		0.8
Usery Mountain Regional Park (For additional trails, go to <u>mario</u>			well Roa	d)			
Amigos Wash		Х	Х	<u>X</u>	<u>X</u>		<u>1.2</u>
<u>Blevins</u>	•	X	<u>X</u>	Х	Х		3.0 (RT
Cat Peaks		Х	Х	Х	Х		1.1
Pass Mountain	•	Х	Х	Х	Х		7.5 (RT
Ruidoso		Х	Х	Х	Х		1.3
Vista		Х		Х			0.5
Wind Cave	•	Х		Х			1.5
White Tank Mountain Regional For additional trails, go to maric			trus Road)			
Bajada		X	Х	Х	Х		1.1
Ford Canyon	•	X	Х	Х	Х		7.4
Ironwood		Х	Х	Х	Х		0.9
Mesquite Canyon	•	Х	Х	Х	Х		5.0
Mule Deer (Maricopa Trail)		Х	Х	Х	Х		3.4
Waddell		Х	Х	Х	Х		1.0
Waterfall (Expert Pick)	•	Х		Х			0.9
Wildlife		Х	Х	Х	Х		0.2

*The difficulty level listed for each trail is a subjective guideline based on the average hiker's skill and stamina. Not all trails are listed. Please see park websites for full listings.







