The following route descriptions provide the information you need to help you plan your rides. Whether you're cycling for an hour, a day, or longer, each of these routes gives you a variety of places to ride and sights to see. On the road, look for signs like the one shown here that mark the routes.



ROUTE 1: 31 MILES

This north-south route bisects the county, connecting Level Cross, Randleman, Asheboro and Seagrove. Lightly traveled country roads take you through rolling farmlands, forests and lightly settled areas. Traveling south, the hills get steeper as you skirt the once-lofty Uwharrie Mountains. Extra caution is recommended in the Asheboro area and around the zoo, where roads are sometimes busy. Some portions of the route are remote, with no services for ten miles or more, so be sure to carry water and snacks.

There are a great variety of things to do along this route Stop in Randleman for a refreshing break at the Deep River Park or visit the Richard Petty Museum, featuring cars and memorabilia of this icon of NASCAR racing. Asheboro, with its numerous restaurants and parks, makes an ideal lunch stop at the halfway point. The NC Zoological Park, accessed through the African Pavilion entrance along the route, will transport you to exotic animal habitats from around the globe. In Seagrove, the numerous potteries and the exhibits at the NC Pottery Center provide an overview of the pottery industry, first established in the area during the 1700s.

ROUTE 3: 40 MILES

Oriented from north to south, this route traverses the western portion of the county from Archdale to Seagrove and provides access to an abundance of parks and natural areas. Stop to picnic, hike or just take a break at Creekside Park in Archdale, Lake Reese mid-way along the route

and the Birkhead Mountain Wilderness in the Uwharrie National Forest. Other points of interest include the old Pisgah Covered Bridge, the NC Aviation Museum and the town of Seagrove, headquarters for the area's pottery industry.

For most of its distance, this route follows lightly traveled country roads. However, extra caution is advised at the northern end where traffic volumes are higher. You can



avoid some of this traffic by using the greenway from Creekside Park to nearby neighborhood streets as an alternative to US 311 (see Archdale inset). As you head south, these busier roads soon give way to quiet lanes through verdant farmland, ending in the lush woodlands of the Uwharrie

National Forest. The area's topography means lots of hills and curves but the vistas make it well worthwhile. This part of the county is remote with few services so plan to take water and snacks with you.

ROUTE 5: 32 MILES

This route across northern Randolph County connects the towns of Archdale, Level Cross, Liberty, and Staley. White-fenced farms and one-lane bridges lend charm to the up-and-down of the rolling countryside, which is graced by a myriad of wildflowers during spring and summer. Most of the route follows quiet country roads, but watch for heavier traffic in the first few miles, as you leave Creekside Park in Archdale. This route shows connections to the cross-state Mountains to Sea (Route 2) and Piedmont Spur (Route 6) and to the Alamance County bicycle route system.

ROUTE 6: 31 MILES

This route is a portion of the 200-mile cross-state Piedmont Spur Route, from Morganton to Snow Camp. Peaceful and rural, this section of the route curves through the eastern edge of Randolph County with its rolling hills of verdant farmland interspersed with forests. It connects Seagrove and Staley and provides access to the NC Zoological Park's African Pavilion via the intersection with Bike Route 1.

ROUTE 7: 33 MILES

This east-west route, which could be called the route of lakes and parks, covers the mid-section of Randolph County, passing through Asheboro, Franklinville, and Ramseur before ending in Staley. Curvy and undulating, the route passes widely spaced houses and forests interspersed with pastoral settings along fairly smooth roads.

Recreational opportunities abound along this route. Lake Reese, Lake Lucas and the Pell Recreation Facility (Ramseur Lake) all make great places to stop for a picnic or to just relax by the water. Riverside Park in Franklinville offers picnic tables on the banks of the

UNSIGNED CONNECTOR ROUTES

These unsigned routes provide links between the signed routes within Randolph County as well as connections to existing routes in Moore, Alamance, Chatham, and Guilford counties. The unsigned routes can serve as shortcuts between signed routes or can link routes for additional mileage.

Bicycling Randolph County

From its ancient mountains to its swift rivers, Randolph County melds its interesting history and current vitality to offer diverse attractions from a historic covered bridge to the North Carolina Zoological Park.

Located in the Piedmont region, Randolph County offers an abundance of peaceful roads that are great for bicycling. Glide through the quiet countryside of undulating farmland, rest in shaded parks, and stop for refreshments at one of many country stores. Explore the friendly towns and busy Asheboro, with its many restaurant choices. The county's many lakes and parks provide a tranquil respite from pedaling. For more physical challenges, try the routes in the southwestern section where the

slopes of the ancient Uwharrie Mountains can still intimidate, even if their altitude is less than it once was. These remote areas mean less traffic but also fewer services, so plan to carry snacks and water with you.

This map shows a 255-mile system of routes that can be combined for innumerable touring options. The

Randolph County system includes five signed routes (Routes I, 3, 5, 6, and 7) covering I67 miles, through most parts of the county. Route 6 across the southern part of the county is a segment of the cross-state Piedmont Spur Bicycling Highways Route. The northern routes include 33 miles of the High Point Area Bicycle Routes 4, 6, and 8 that dip into Randolph County. Unsigned connector routes, totaling 55 miles, link signed routes within the county and also connect to bike routes in Moore, Chatham, Guilford and Alamance counties.

The friendly people, beautiful vistas and miles of smooth roads make bicycling in Randolph County well worth the effort.

NORTH CAROLINA POTTERY CENTER

North Carolina's pottery tradition dates to prehistoric

times when Native Americans used the region's abundant

clay for a variety of household goods. Situated in

Seagrove, one of the oldest and largest communities of

working potters in the country, The Pottery Center

houses a permanent collection of over 200 pieces of

pottery, artifacts, and photographs that interpret this

contemporary work by the state's potters as well as infor-

mation on historic traditions. Display and information

services help visitors find their way to the many different

potteries in the area. Admission is charged.

unique cultural resource. Changing exhibits display

In North Carolina, the bicycle has the legal status of a vehicle. This means that bicyclists have full rights and responsibilities on the roadway and are subject to the regulations governing the operation of a motor vehicle. Under North Carolina law, bicyclists are required to:

- · Ride on the right in the same direction as other traffic
- Obey all traffic signs and signals

a distance of 200 feet.

Bicvcle Laws

· Use hand signals to communicate intended movements · Equip bicycle for night riding with a front lamp visible from 300 feet and a rear reflector that is visible from

In addition, cyclists under the age of 16 are required by North Carolina law to wear an approved bicycle helmet.

Safety Tips

- · Ride defensively and in a predictable manner
- · Wear a bicycle helmet every time you ride your bike
- · Avoid riding at night, if possible.
- · When riding in a group, ride single file
- · Wear bright-colored clothes to increase your visibility • Be courteous to other drivers
- · Keep traffic flowing by helping motorists pass safely

Resources

Asheboro-Randolph Chamber of Commerce 317 E. Dixie Drive Phone: 336.626.2626 Fax: 336.626.7077 Email:chamber@asheboro.com Website:<u>http://chamber.asheboro.c</u>

Randolph County Tourism P.O. Box 4774 Phone: 336.626.0364 or 800.626.2672 Fax: 336.626.0977 Email:tourism@VisitRandolph.org Website: www. VisitRandolph.org


Department 123-B Davis Street P.O. Box 1106 Asheboro, NC 27204-1106 Phone: 336.626.1240 Website: www.ci.asheboro.nc.us

North Carolina Zoological Park 4401 Zoo Parkway Asheboro, NC 27203 Phone: 800.488.0444 Website: www.nczoo.org

Uwharrie National Forest Uwharrie Ranger District 789 NC Hwy. 24/27 East Troy, NC 27171-9332 Phone: 910.576.6391 Website: www.cs.unca.edu/nfsnc/ recreation/uwharrie

Division of Bicycle and Pedestrian Transportatior 1552 Mail Service Center Raleigh, NC 27699-1552 Phone: 919.733.2804 Fax: 919.715.4422 Email:bikeped_transportation @dot.state.nc.us Visit the Division's website www.ncdot.org/ transit/bicycle for maps of cross-state, regional, and and safety tips, a calendar of bicycle events, and list-

This map was produced in conjunction with the Asheboro-Randolph County Chamber of Commerce. Funding for this enhancement project was provided through the NC DOT Transportation Improvement Program. 10,000 copies of the map were printed on recycled paper at \$.45 a copy and are distributed free of charge. Published January, 2003.



Division of Bicycle and Pedestrian Transportation

Randolph County

Randolph County straddles the Uwharrie and Deep river drainage basins in the heart of North Carolina where the Catawba Indians held sway before European settlers appeared. The county was named in honor of Peyton Randolph of Virginia, the first president of the Continental Congress. Predominately settled in the eighteenth century by Quakers, the county has always followed a different path from the southern mainstream. Its inhabitants launched the anti-tax War of

the Regulation in 1770 and endured a fratricidal internal war between Whigs and Tories during the Revolution.

The staunch abolitionist views of the Society of Friends resulted in the direct involvement of its members in the Underground Railroad. During the 1830s when cotton agriculture was king, local residents were some of the first in the state to create industrial production in local textile mills. The Civil War saw the county under martial law as state troops tried to preserve law and order in the face of anti-Confederate activism, draft resisters and roving bands of anti-government guerrillas.

Textile mills are no longer the industrial backbone of the county, having yielded their place to wood-working operations, which have evolved from traditional chair and porch rocker factories to modern manufacturing giants. However, despite the county's pioneer role in industrialization, it has retained a strong foothold in agriculture. More than 1,300 Randolph County farms generate more than \$200 million in annual agricultural income. It is the number one county in North Carolina for both dairy and beef cattle operations. Specialty niches have been created by smaller scale "agri-tourism" businesses such as the Goat Lady Dairy, which produces some 7,500 pounds of cheese each year, and Rising Meadow Farms Bed and Breakfast Inn, which produces wool and mutton.

Pottery photos courtesy of the Division of Tourism, Film and Sports Development.

Asheboro, the county seat, was built in 1796 on land that the county had purchased in 1793. "Asheborough," as it was spelled then, was named in honor of Samuel Ashe, a distinguished soldier and statesman during the American Revolution who afterwards became governor of North Carolina.

The oldest tourist attraction in the area is the continuous 250-year-old pottery tradition. In colonial times, the

> English crown prohibited craftsmen from producing merchandise for local use as a way to keep the colonies dependent on English goods. A number of potters who had come from Staffordshire, England found this policy unacceptable and moved inland, where the watchful eyes of the king's governors would not find them. Attracted by good surface clays in this region, today more than a hundred potters live and work in the Seagrove area. The North Carolina Pottery Center in Seagrove offers a visitor's center with permanent and changing exhibits that overview

the pottery industry. In addition, the individual potteries along the county's back roads welcome visitors with demonstrations and sales of their wares.

To the west of Seagrove, the historic Pisgah Covered Bridge recalls an era of horse and wagon and marks a gateway to the Uwharrie National Forest and its Birkhead Mountain Wilderness Area hiking trails. The county's premier tourist attraction is the NC Zoological Park, opened in 1974, which draws about 800,000

Retaining its strong historical heritage while building for the future, Randolph County offers an interesting blend of natural beauty and unique attractions that make it a particularly suitable area for bicycling.

NORTH CAROLINA ZOOLOGICAL PARK

When you visit the North Carolina Zoological Park, you'll feel as though you've stepped onto another continent. The zoo's 500 acres provide native-like habitats for animals from North America and Africa in the largest natural habitat zoo in the world. The county's premier tourist attraction, it draws about 800,000 visitors each year. The North American side of the facility is home to seals and polar bears, bison and elk as well as the indoor Streamside and Sonora Desert pavilions. The zoo's African habitats feature nine large outdoor exhibits for zebras, ostriches, baboons, elephants, gorillas, giraffes

and rhinoceros. The luxuriant vegetation of the Forest Aviary offers ample perches for the brilliantly colored tropical birds that call this home. Let your imagination run wild at the zoo. The zoo is open year round, closing only for Christmas Day and occasional severe weather days. Admission is charged. www.nczoo.org. or

NORTH CAROLINA AVIATION MUSEUM

Established in 1996, this museum and aircraft conser-

vation workshop will take you back to another era. The

museum, housed in a large hangar, includes numerous

examples of America's greatest warplanes from WWII

through Vietnam, many of which are still flyable. Around

the perimeter of the hangar, you will find one of the most

extensive collections of authentic military uniforms and

memorabilia in the southeastern United States. An on-

site gift shop offers aviation t-shirts and model planes.

Admission is charged. While the museum is generally

open 7 days a week, it may be closed on weekends from

April through October because the aircraft are partici-

pating in air shows. 336.625.0170.

RICHARD PETTY MUSEUM

'King" of NASCAR auto racing. The is charged. 336.495.1143.

PISGAH COVERED BRIDGE

One of the few remaining covered bridges in North Carolina, the Pisgah Covered Bridge now serves only foot traffic since the roadway has been re-routed around it. Its sturdy wooden timbers are reminiscent of days when horses and buggies were the preferred mode of transportation. The bridge nestles in a wooded area with picnic tables and an inviting loop trail for hiking along the creek banks.

www.ncpotterycenter.com or 336.873.8430.

This official museum and racing headquarters are a testament to Randolph County native Richard Petty, called the museum displays videos that highlight Petty's racing career and showcases exhibits of his race cars, trophies and awards, mementos, and other racing items. The museum is open year round, Monday through Saturday. Admission

DEEP RIVER NATURE TRAIL

Located off Main Street in Randleman, this hardpacked trail (one-third of a mile) starts in a park area next to the Deep River. The nicely shaded park, open

from 6:00 AM until IO:00 PM, offers picnic tables and grills. Bicycles are allowed on the trail and fishing is permitted in the park. Camping and swimming are not permitted.

LAKE REESE AND LAKE LUCAS

Operated and administered by Asheboro Parks & Recreation Department, these long and narrow lakes, the banks of which are mostly wooded, are open to the public from 6:30 AM until dusk on most days. Lake Reese is closed on Tuesdays from

March 15-November 15 and closed on Monday and Tuesday November 16-March 14. Lake Lucas is closed on Wednesdays from March 15-November 15 and on Wednesdays and Thursdays November 16-March 14 The facilities at both lakes include restrooms, picnic areas and grills. Drinks and concessions are available at the park office. Swimming is not permitted. For more information, access the Parks and Recreation web site at www.ci.asheboro.nc.us.

UWHARRIE NATIONAL FOREST

This large recreation area in southwestern Randolph County encompasses much of the Uwharrie Mountains,

remnants of an ancient chain of island volcanoes that were active some 600 million years ago. The derivation of the name Uwharrie has been ost although some attribute it to an old Indian term for "rocky soil." Located at the edge of an ancient ocean that no longer exists, these peaks - according to some

evidence — once exceeded 10,000 feet in elevation, making them one of the oldest mountain ranges in the world. A few remaining peaks — all under I,000 feet remind us of their former grandeur. Covered with

> rhyolite, an extremely hard and smooth volcanic product, these mountains proved an abundant source of stone for arrowheads and tools for Native Americans who inhabited this region from 12,000 BC. Some of the oldest Indian artifacts on the East Coast have been recovered here, yet few tribes remained in the area when the European settlers arrived.

The Birkhead Mountain Wilderness within the national forest offers hikers a naturally beautiful retreat from civilization with a few remnants of long-gone Indian and pioneer settlements. The 13 miles of interc trails can be reached from two main trailheads located off Lassiter Mill Road. While these trails are not long, they offer surprising climbs in places. Highlights along the trails include the Rush Gold Mine and an old rock chimney at the former Bingham home place. Other numerous homesteads and Indian camps have long since been reclaimed by the majestic forests.

Pell Recreation Facility

The central feature of this park is the long, narrow lake, which serves as a public water supply for Ramseur and the surrounding area. Open dawn to dusk, Tuesday through Saturday, the facility offers picnic tables and grills, restrooms, a playground, volleyball nets, a boat launch, and boat and equipment rentals. Swimming and bank fishing are not allowed. A second entrance off Ramseur Lake Road leads to the First Aid station. The facility is administered by the Ramseur Parks & Recreation Department.



Bicycling Randolph County FOREST COUNTY MOORE COUNTY MONTGOMERY Archdale Legend Asheboro Archdale Asheboro 26 Franklinville 31 8 • Lake Reese Franklinville Route 1 - Level Cross, Randleman ▲ Country Stores Unsigned Connectors 17 13 21 • Level Cross Lake Reese Route 3 – Archdale to Seagrove High Traffic Areas **Full Service Areas** Level Cross 10 16 22 25 Liberty Divided Highways **X** Campgrounds Route 5 – Staley, Liberty, Level Cross, 31 23 15 36 21 NC Zoo Liberty ○ Restaurants Route 6 - Segment of Piedmont Spur Be 34 8 16 21 24 26 Ramseur NC Zoo Route 7 – Staley, Ramseur, Franklinville Asheboro, W. Randolph Co. **P** Bicycle Shops Ramseur 30 II 3 24 2I I3 I5 Seagrove ----- Railroads Creeks and Rivers 40 16 22 25 32 31 8 20 Staley Points of Interest Seagrove Route 4,6,8 – High Point Area Routes 35 20 10 33 25 4 22 9 27 Randleman Staley Airport 16 10 15 23 6 25 18 18 25 27 Randleman

About the Map

Whether you wish to take a short ride, an all-day trip or a longer overnight tour, the resources you need to plan your ride are all here. A 255-mile system of bicycle routes is highlighted on the map: five signed routes totaling 167 miles, an additional 55 miles of unsigned suggested connector routes and 33 miles of the High Point Area Bicycle Routes that dip into Randolph County. By combining various portions of these routes, endless trip options are possible.

In addition to showing the bike routes, the map includes a wealth of other information. The locations of all services such as country stores, campgrounds, and restaurants are pinpointed with symbols, as shown in the legend. Campgrounds make good base camps and provide opportunities for multi-day travel over various parts of the route system. Towns that provide overnight accommodations, restaurants and other amenities are marked with a star. Points of interest are marked with a large dot.

Names are shown for all roads that are part of the route system or which cross a route. Busier sections of the routes, where extra caution is recommended, are clearly marked. On the road, these areas are posted with "Share the Road" signs, like the one shown below.

Enlarged inset maps of Asheboro, Archdale, Staley, Liberty, Seagrove, Randleman and Franklinville/Ramseur are included to help you navigate these areas and locate points of interest.

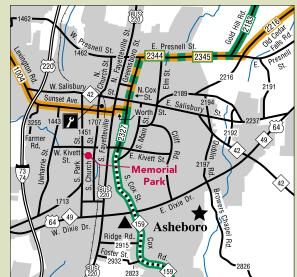
Have a safe and enjoyable ride. Please remember to be courteous to other road users.



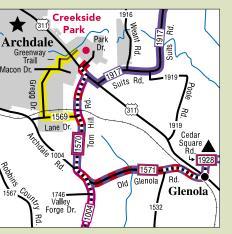
A Note of Caution

The highlighted bicycle routes shown on this map follow roads of the North Carolina highway system and local streets. These roads do not include any special accommodations for bicycles, such as paved shoulders or bike lanes. Care has been taken to select more lightly traveled roads. In a few places, however, short segments of more heavily traveled roads are used to make connections where no other options exist. These areas are marked with "Share the Road" signs to alert motorists o the presence of cyclists. The Randolph County bike routes are not designed to be used by children, as their ability to judge traffic conditions and driver actions is not well developed.





Archdale



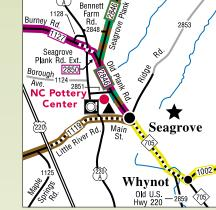
Seagrove

Staley

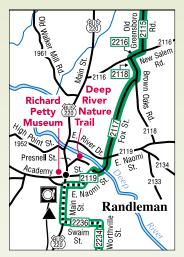


Liberty

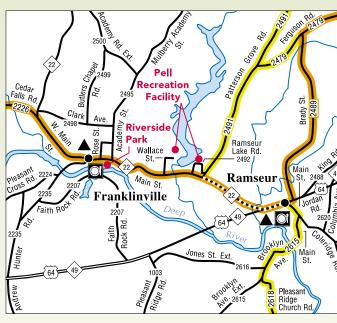




Randleman



Franklinville/Ramseur



SCALE FOR ENLARGEMENTS
0 1 2 MIL