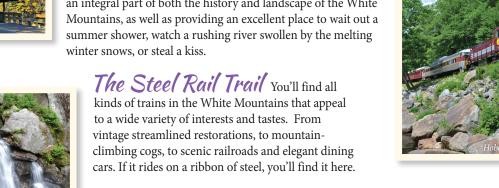
Discover the "Trails within the Trail"

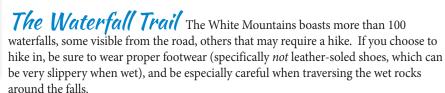
Traveling through the region, you'll discover that our covered bridges, waterfalls, historic sites, and railroads constitute their own itineraries; you can follow these "Trails within the Trail" by making use of the icons that relate to each specific theme.




The History Trail The White Mountains region is rich in historical fact, legend, and lore; with a nudge in the right direction, you can learn about everything from the ancestry of the View-Master, to the origins of skiing in America, to the surroundings required to spur the creative juices of one of America's Poet Laureate, Robert Frost.

The Covered Bridge Trail Covered bridges are an integral part of both the history and landscape of the White Mountains, as well as providing an excellent place to wait out a summer shower, watch a rushing river swollen by the melting winter snows, or steal a kiss.





THE WHITE MOUNTAIN NATIONAL FOREST RECREATION PASS



The White Mountain National Forest is one of the most heavily used National Forests in the country. With that use comes a large workload to maintain the recreation facilities. As a result, a program is in place to collect fees for recreational use.

All unattended vehicles parked on National Forest land must display a Recreation Pass where signed. There are three pass options: a \$5 day pass available on site, a \$30 (single vehicle) or \$40 (two-vehicle) annual pass for those who use the Forest year-round. Recreation passes are available at area businesses, USFS Information Centers, and the White Mountains Visitors Center. For those holding the America the Beautiful Pass, AccessPass, and Senior Pass, parking is free.

Note: prices current for 2019; information and rates subject to change.





Scenic Byways are located in the White Mountains Region of New Hampshire, approximately two hours north of Boston, Massachusetts and three hours south of Montreal, Quebec


To learn more about New Hampshire's Scenic Byways, visit www.whitemountainstrail.com and www.ctrivertravel.net For information about the National Scenic Byways Program, visit www.byways.org

An audio tour CD is available for purchase at the White Mountains Attractions Visitor Center. The tour is also available as a free download online at






White Mountains Attractions Association 200 Kancamagus Highway • North Woodstock, NH 03262 • USA www.visitwhitemountains.com • (800) 346-3687



A driving guide to the National Scenic Byways of New Hampshire's







White Mountains Attractions Association Post Office Box 10 • North Woodstock, NH 03262 • USA www.visitwhitemountains.com • (800) 346-3687

MILE 1-5 NORTH WOODSTOCK TO FRANCONIA NOTCH Set your odometer to (0.0) at this point. The White Mountains Trail begins at the White Mountains Visitor Center in North Woodstock and travels in a 100-mile loop around the White Mountains. At the Visitor Center, stop in for information, exhibits, and meet the friendly moose and bear.

As you leave the Visitor Center, turn left onto Route 112W. Just up the road you'll reach the first crossroads, in the center of North Woodstock. SIDE TRIP: If you continue up Rte. 112W, you'll find Lost River Gorge & Boulder Caves, a natural wonder that has drawn visitors since the 1900s. Tour the fascinating gorge on boardwalks and explore the caves.

CONTINUE THE TOUR by turning north onto Route 3 at the lights, where you'll see the village of North Woodstock. The town center is great for strolling and restaurants, and has a great General Store and Sugar House. On this route you'll pass some of the White Mountains' most popular family attractions, including Clark's Trading Post (2.0) with its trained bears, antique Americana and steam trains; and Whale's Tale Water Park (3.8) an award-winning water park, recently named "Best in Class Water Park in America."

Farther north, you encounter the Indian Head Profile (4.7) on Mount Pemigewasset which is seen on the western (left) side of Route 3, and a tower on the right where you can get a 360 degree view.

On or near the Trail in this region:

12, White Mountains Attractions Visitor Center 200 Kancamagus Hwy., Rte. 112, North Woodstock 603-745-8720; 800-346-3687 visitwhitemountains.com ዉ 🚹 👔

2 Kancamagus Collectables 40 Kancamagus Hwy. (Rte. 112), North Woodstock

3 Agassiz Basin Rte. 112, east of the jct. of Rtes. 112 & 118

4 Maple Haven Campground 109 Lost River Rd., North Woodstock 603-745-3350 maplehavencampground.com

5 Lost River Gorge & Boulder Caves 1712 Lost River Rd. (Rte. 112), North Woodstock 603-745-8031 LostRiverGorge.com § 🖎 🕦 👸

6 Paradise Falls Rte. 112, at Lost River Gorge 🔊 🖇

7 Allen Hollis Bridge (1981) Rt. 112, North Woodstock in Lost River Gorge

8 Bridal Veil Falls 2.5 mi. Coppermine Trail off Rte. 116 near Easton 9 Bath Bridge 375' (1832) 4-span west of US 302 at Bath Village

10 The Brick Store 21 Lisbon Rd., Bath 603-747-2074 thebrickstore.com 11 11 Haverhill/Bath Bridge 256' (1829) NH 135, 2-span ¼ mi. north of US 302 at Woodsville

12 Swiftwater Bridge 158' (1849) north of NH 112 in Bath at Swiftwater

13 Swiftwater Waterfall Rte. 112, just south of jct. of 112 & 302 near Bath

14 Beaver Brook Scenic Area Route 112W, Kinsman Notch

15 Lincoln/Woodstock KOA Campground 1000 East Side Rd., Woodstock 603-745-8008; 800-562-9736 KOA.com

16 Jack O'Lantern Resort & Golf 1668 DW Hwy., Woodstock 603-745-8121; 800-227-4454 jackolanternresort.com 🔄 🕕 📧

17 Jack O'Lantern Bridge 76' (1986) Rte. 3, Woodstock, ¼ mi. south of I-93 Exit 30

18 Montaup Cabins 36 Main St., Rte. 3, North Woodstock 603-745-5615 montaupcabins.com

19 Wilderness Inn Bed & Breakfast 57 South Main St., North Woodstock 603-745-3890

20 Peg's Restaurant 97 Main St., North Woodstock 603-745-2740

21 Fadden's General Store & Sugarhouse 109 Main St., North Woodstock 603-745-8371 nhmaplesyrup.com 🖰 REC

22 Woodstock Inn 135 Main St., North Woodstock 603-745-3951; 800-321-3985 WoodstockInnNH.com 🔄 🕕 📧

23 Polimeno Realty 137 Main St., North Woodstock 603-745-8289; 866-359-8289 polimenorealty.com

24 Western White Mountains Chamber of Commerce 159 Main St., North Woodstock 603-745-6621 westernwhitemtns.com

25 The Christmas Loft 259 Main St., North Woodstock 603-745-2444 christmasloft.com **26 Riverbank Motel & Cabins** 183 Connector Rd., Lincoln 603-745-3374; 800-633-5624 riverbankmotel.com 🛌

27 Clark's Trading Post 110 Daniel Webster Hwy. / Rte. 3, Lincoln 603-745-8913 clarkstradingpost.com 🖇 🖎 🕦 🖺

28 Clark's Trading Post Bridge Railroad Bridge 120' (1965) 110 US Rte. 3, Lincoln

29 Country Bumpkins Campground & Cabins Country Bumpkins Rd., Lincoln

603-745-8837 countrybumpkins.com 🔼 🔄 **30 Mt. Liberty Cabins & Motel** 10 Liberty Road, Lincoln 603-745-3600 mtlibertylodging.com

31 Georgiana Falls Off Hanson Farm Rd., Lincoln 1.3 mi. hike to Lower Falls

32 Whale's Tale Water Park 481 Daniel Webster Hwy., Lincoln 603-745-8810 🕽 whalestalewaterpark.net 🖇 ᅭ 🕧 🗂

33 Green Village Cabins Rte. 3, Lincoln 603-745-6623 greenvillagecabins.com **34 Indian Head Resort** 664 Rte. 3, Lincoln 603-745-8000; 800-343-8000

indianheadresort.com 🔄 🕦 🦰 REC 35 Parker's Motel 750 US Rt. 3, Lincoln 800-766-6835 parkersmotel.com

MILE 5-12 FRANCONIA NOTCH

Driving north into Franconia Notch State Park, you'll come to The Flume Gorge & Visitor Center (5.5), an area with a natural 800-foot chasm with waterfalls, covered bridges, a scenic pool, glacial boulders and The Wolf's Den Cave. Even if you don't go through the gorge, stop at the informative visitor center to see the displays, the free movie, and get a cup of coffee at the cafe.

Heading north on Route 3, the road soon joins I-93/Franconia Notch Parkway, which takes you through the spectacular scenery of 6,440-acre Franconia Notch State Park along a route framed by the towering peaks of the Kinsman range on the left and the Franconia range on the right. A "Notch" is the pass between two

Up the road from the Flume Gorge is the Basin (7.1), a deep glacial pothole at the foot of a waterfall; Boise Rock (9.5), which is ideal for viewing Cannon Cliff; and the former site of the Old Man of the Mountain natural stone profile (10.5).

Turn off at Exit 34B for a ride on the Cannon Mountain Aerial *Tramway* (10.8) with spectacular views of the high peaks from the top. Here you'll also find the Old Man of the Mountain Museum which examines the history and destruction of the famous natural stone profile, and The New England Ski Museum, which offers a look at our skiing heritage. For a refreshing dip and a great view, turn off at Exit 34C (11.5) to Echo Lake Beach. A right hand turn off the exit brings you instead to the Hugh J. Gallen scenic overlook bridge—also known as Sunset Bridge for its colorful views.

IZLINGS ICONS KEX

Cathedral and White Horse Ledges (west of North Conway) on the right (61.4) affords a wonderful view of the Saco River, South of North Conway Village, Rte. 16 climbs Pine Hill. A pullout Continue on Rte. 16 through the village and past the outlet shops. course and more, Cranmore really is North Conway's playground. With skiing, a mountain coaster, giant swing, an aerial adventure Resort (58.8) has been entertaining families for over 80 years. landscape of Crawford Notch. Just off Rte. 16, Cranmore Mountain duration to Conway, Bartlett, or north through the dramatic 1874. You can chose from scenic round-trip train rides of varying and its beautifully restored Victorian station, which was built in Conway, home of the historic Conway Scenic Railroad (58.2) through the popular resort town and shopping mecca, North overlook of Mt. Washington. Continuing south, Rte. 16 passes Scenic Vista (56.2), a state welcome Center with a stunning scenic one of the most famous viewpoints in the state: the Intervale Back on Rte. 16 at the intersection with Rte. 302, head south to MILE 53-64 NORTH COUWAY AND COUWAY

115 Glen Ellis Falls Rte. 16 in Pinkham Notch 114 Crystal Cascade Off Rte. 16 .3 mi. trail from Pinkham Notch Visitor Ctr. Itst mort .im \(\text{.} \) instruction (mistronom) liest while at Mountain (mistronom) is the state of the SEEZ-004-E00 method, t2 beoilety 25 Railroad St., Gorham Historical Society aorhammotommerhog 111 Gorham Motor Inn 324 Main 5t., Gorham 603-466-3381 TTO KAIT NH 196 Main 5t, Gorham 603-545-45545 raffnh.com REC whitebirchescampingpark.com 709 White Birches Camping Park 218 State Rte. 2, Shelbume 603-466-2022 greatglentrails.com REC 80F Great Glen Trails Outdoor Center 1 Mt Washington Auto Rd., Gorham 603-466-2333 💲 🦺 🕧 🗪 mos.beorotuenotpnirksewtm Mt. Washington Auto Road 1 Mt. Washington Auto Rd., Rte. 16, Gorham 603-466-3988

106 Wildcat Mountain Rte. 16, Pinkham Notch 888-5KI-WILD skiwildcat.com **105 Inn at Ellis River** 17 Harriman Rd., Jackson 603-383-9339; 800-233-8309 104 Jackson Falls In Jackson Village beside Carter Notch Rd. 103 Snowflake Inn 95 Main 5t., Jackson 603-383-8259 thesnowflakeinn.com

Ş 🖫 🕕 🚾 🚥

jacksonnh.com 🚺 102 Jackson Area Chamber of Commerce Rt. 16, Jackson 603-383-9356 107 Honeymoon Bridge 122' (1876) Jackson Village at jct. of NH 16 and 16A

100 Nordic Village Resort Rte. 16, Jackson 603-383-9101; 877-564-7829 98 Diana's Bath West Side Rd., Morth Conway

Te Golden Apple Inn 322 Rte. 302, Glen 603-883-9680 goldenappleinn.com

96 Bartlett Bridge 167' (1857) west of US 302, 4½ mi. east of Bartlett **T** coveredbridgehouse.com 🦺 🖿 404 Rte. 302, Glen 603-383-9109; 800-232-9109 💲 🦰 🕕 📧 🚥 mos.dzetitte 94 Attitash Mountain Resort 775 Rte. 302, Bartlett 603-374-2368; 877-677-7669

On or near the Trail in this region: America's oldest manmade attraction.

as well as the Mount Washington Observatory. This Auto Road is At the summit is a cafeteria, gift shop, small museum, and a post office, rather not drive yourself, regularly scheduled Shuttle vans are available. now make the trip to the top of New England every summer. It you'd 360° views on a clear day. First opened in 1861, more than 45,000 cars to the summit, an amazing mountain experience offering spectacular Or you may choose to drive the eight mile Mt. Washington Auto Road

the mountain. There are trails to a waterfall and picnic spots at the base. and Tuckerman's Ravine. It also offers a thrilling ZipRider trip down the summit in the summer for incredible views of Mount Washington Wildeat Mountain is a ski area which offers a scenic gondola ride to

1878 it spans the Ellis River and is still used for daily traffic. the winter and a covered bridge called the Honeymoon Bridge. Built in the pretty village of Jackson, with its good restaurants, golf, skiing in Past Story Land is also the place for a pleasant side trip off the Trail to

shows. It's a perennial favorite with something new every year. the wonderful world of childhood with all sorts of rides, activities and just up the road is Story Land a family favorite. Here you'll explore three much loved attractions, and villages well worth the trip. First, SIDE TRIP: Just north of the junction of Rte. 302 and 16 in Glen are

and the junction with Rte. 16 (52.6). past Attitash, on Rte. 302 is the Bartlett Covered Bridge (50.8) with its chairlift ride, mountain biking, bungee trampoline, and lots more. Just of fun, Attitash offers an alpine slide, a mountain coaster, zipline, scenic a ski resort and summer recreation attraction. Loaded with mountains Before reaching Glen on your right is Attitush Mountain Resort (49.0), Місе 49-53 Вте. 302: Вактеетт тики Ссеи

93 Gvand Summit Hotel at Artitash 104 Grand Summit Rd., Rie. 302, Bartlett 603-374-6700; [1] 92 Bartlett Inn & Cottages 1477 US Rte. 302, Bartlett 603-374-2353; 800-292-2353 Vanncy Cascade About 2.4 mi. in from Rte. 302, south of Crawford Notch OP Arethusa Falls Path X mi. south of Willey House site in Crawford Notch; trail 1.3 mi. 89 Ripley Falls Rte. 302, Crawford Motch; take Ethan Pond Trail, 1/s mi. in on the left 🔘 88 Flume & Silver Cascades North of Rte. 302 in Crawford Notch :noigsy sint ni linyT sht rasn yo nO

joins Route 16 south through North Conway and Conway. Trail, continue on Rte. 302 past Bear Notch Road east to Glen, where it CONTINUE THE TOUR: and to experience the full White Mountains

extraordinary views of Crawford Notch. (which is open spring to late fall), including one overlook that offers Highway at (76.5). There are several scenic turnoffs along the road onto Bear Notch Road (46.4), which connects with the Kancamagus SIDE TRIP/SHORT CUT: In Bartlett Village, you can turn right

known for a wealth of outlet shopping—over 100 stores. things to see and do that vacationers come year round. The Valley is there are 5 downhill ski areas, miles of cross-country trails and so many the early 1800's, the Valley became a winter resort in the 1930s. Today Valley, which begins in Bartlett Village (46.1). A summer resort since The next section of the Trail takes you through the Mount Washington

century, including Livermore on the Sawyer River Road (42.4). of now abandoned logging towns that flourished at the turn of the White Mountain National Forest in 1912. Today you can visit sites Lancaster, sponsored the Weeks Act, resulting in the creation of the White Mountains region. Congressman John Wingate Weeks, of At the turn of the 20th century, logging threatened to decimate the

Bemis Bridge trailhead (40.2); and Nancy Brook Bridge (40.6). trail (38.0) leading to one of the highest waterfalls in New Hampshire; with its views of Frankenstein Cliff (37.5); parking for Arethusa Falls Appalachian Trail is close by (35.7); as are Dry River Campground, are available at the Visitor Center. You're likely to see hikers as the landslide. Information about the State Park, restrooms and picnic sites where the Willey family of seven and two hired men died in an 1826 Two miles farther is the site of the historic Willey Slide (34.6),

Cascades, just two of the waterfalls along this stretch of the trail. pull off (32.7) and Silver (32.8) and Silver (32.8) natural rock formation known as Elephant Head (32.1). Slow down and Park, 6 miles of rugged beauty in a mountain pass. Above the road is a of the Saco River. You are now at the entrance to Crawford Notch State hiking information and a view across the road to Saco Lake, headwaters The Depot is an Appalachian Mountain Club-run facility offering

the former site of the Crawford House hotel (31.8), and the Crawford the Mt. Eisenhower Wayside Park (30.2), Mt. Clinton trailhead (31.7), and Crawford Notch Sate Park. Along the way are several scenic stops: From Bretton Woods, continue on Rte. 302 through Crawford Notch М11Е 30-49 ВТЕ. 302 ТНВИ СВАМРОВО ЙОТСН ТО ВАВТІЕТТ

\$ (a) \(\begin{array}{c} \begin{array}{ Mount Washington Cog Railway Six miles off Rte. 302, Bretton Woods 603-278-5404;

(I) PEE 1000; 800-258-039 omnihotels.com/mountwashington 1000; 800-258-009; 9001-872-809

86 Omni Mount Washington Resort 310 Mt. Washington Hotel Rd., Bret

48 Deside road, Falls Beside road, Falyan to Cog RR base station. 88 Lower Ammonoosuc Falls Off Rte. 302 between Twin Mountain and Fabyan. on or near the Trail in this region:

standard" was established with the U.S. dollar chosen as the backbone World Monetary Conference met at the hotel and the "gold exchange Mount Washington Hotel holds a special place in history. In 1944, the overlook that rewards you with an iconic postcard view. The Omni Mount Washington Hotel (28.6) Next to the entrance bridge is an in the building, in 1902, of one of the grandest hotels of all: the Omni The tradition of hospitality begun by Abel Crawford culminated

reached the summit on July 3, 1869. Peppersass," the world's first mountain climbing locomotive which the Cog to the top of 6,288-foot Mt. Washington, as well as see "Old builder the right to build a "railway to the moon!" Today you can ride legislature was so doubtful it could be completed that they gave the railway. When the Cog Railway was first proposed, the New Hampshire (base road entrance 27.8), the world's very first mountain climbing cog Just off Rte. 302 in Bretton Woods is the Mt. Washington Cog Railway

Mt. Washington, which is still in use today. was also responsible for building the first path to the summit of Crawford in 1792. Crawford, "the father of White Mountains tourism," The Twin Mountain and Bretton Woods area was first settled by Abel

Mountain Road on the left (26.9). parking, 25.8); a major moose wallow (26.6) on the right; and Cherry trailhead (25.6); the Lower Falls of the Ammonoosuc River (access You'll first encounter the entrance to the Zealand Campground and MOUNT WASHINGTON AREAS MILE 24-30 RTE. 302 THRU THE BRETTON WOODS AND

mos.latometrewb? **S2 Seven Dwarfs Motel** 528 Little River Rd., Twin Mountain 608-846-5535 T8 Profile Deluxe Motel 580 Rte. 35, Twin Mountain 603-846-5522 mos.latomenoendoj 80 Johnson's Motel & Cottages 364 Rte. 35, Twin Mountain 603-846-5561 P9 Mon.non.com | P122 Rte. 35, Twin Mountain 603-846-8047 allegory Inn 222 Rte. 35, Twin Mountain 603-846-8047 earrollmotelandcottages.com **87 Carroll Motel & Cottages** 73 Rte. 3 South, Twin Mountain 603-846-5553 Spo.nistnuomniwt 2222-848-208 77 Twin Mountain Chamber of Commerce School St., Twin Mountain 800-245-TWIN;

76 Israel River Camground 111 Israel River Rd., Jefferson 603-586-7977 moz.dnleelwretew 75 Water Wheel Breakfast & Gift House 1955 Presidential Hwy., Jefferson 603-586-4313

74 Josselyn's Getaway Log Cabins, LLC 4 Blue Spruce Circle, Jefferson 603-586-4507 💲 🚹 🕕 om mos.epellivzetnez al Hwy. (Rte. 2), Jefferson 603-586-4445 72 Roger's Campground & Motel 10 Roger's Campground Rd., Lancaster 603-788-4885 Tallerssugarhouse.com 🚹 📧 se 267 Main 5t., Lancaster 603-788-2719; 877-788-2719 **OVertical Ventures Aviation** 5 Airport Rd., Whitefield 603-616-9246 weathervanetheatre.org **69 Weathervane Theatre** Rte. 3, Whitefield 603–837–9322; 603–838–6072 800-562-9117 twinmountainkoa.com 🔼 68 Twin Mountain/Mt. Washington KOA 372 Rte. 115, Twin Mountain 603-846-5559; 67 Patio Motor Court 952 Rte. 3 North, Iwin Mountain 603-846-575; 800-22/-2846 **66 Carlson's Lodge** 330 Rte. 302, Twin Mountain 603-846-5501; 800-348-5502 65 Along the River Campground 373 Rt. 302W, Twin Mountain 603-846-1026 Moo.lliddoedd

noiger sint ni lintT ent raen ro nO: miles take you past hiking trailheads, and a legendary grand hotel. CONTINUE THE TOUR: turn right onto Rte. 302E. The next few

64 Beech Hill Campground & Cabins 970 Rt. 302W, Twin Mountain 603-846-5521

reindeer to pet and Santa and his elves to visit. spirit with themed rides, shows and festivities. There is a train to ride, family attraction Santa's Village. Santa's was created in the Christmas on Rte. 3 brings you to Jefferson and Whitefield where you will find the village of Bethlehem, known for its cottage architecture. Straight ahead SIDE TRIP: At the traffic light (23.4), a left turn will take you to the

Marshfield, comprise the town of Carroll. Mountain (22.0) which, along with Bretton Woods, Fabyan and and trails (19.1), and through the mountainous village of Twin Mt. Cleveland Overlook (16.9). Next is the Beaver Brook Rest Area path runs 9 miles to the Flume and back. Just up the road is the parking for the Franconia Notch bike path is on the right (13.6); the At Exit 35 (12.5), bear right on Rte. 3M. If you've brought your bicycles, MILE 12-24 RTE. 3 FRANCONIA NOTCH TO TWIN MOUNTAIN

63 The Rocks 4 Christmas Lane, Bethlehem 603-444-6228 therocks.org REC (1) am mon.univisbe 0062-1444-800 mehalhlenen 604-2600 mehalhlenen 608 mehalhlenen 6062-4444 (2016) m 61 Kilburn Stereoscopic Viewer Factory (historic marker only) Rte. 116, Littleton 60 Littleton Food Cooperative 43 Bethlehem Rd., Littleton 603-444-2800

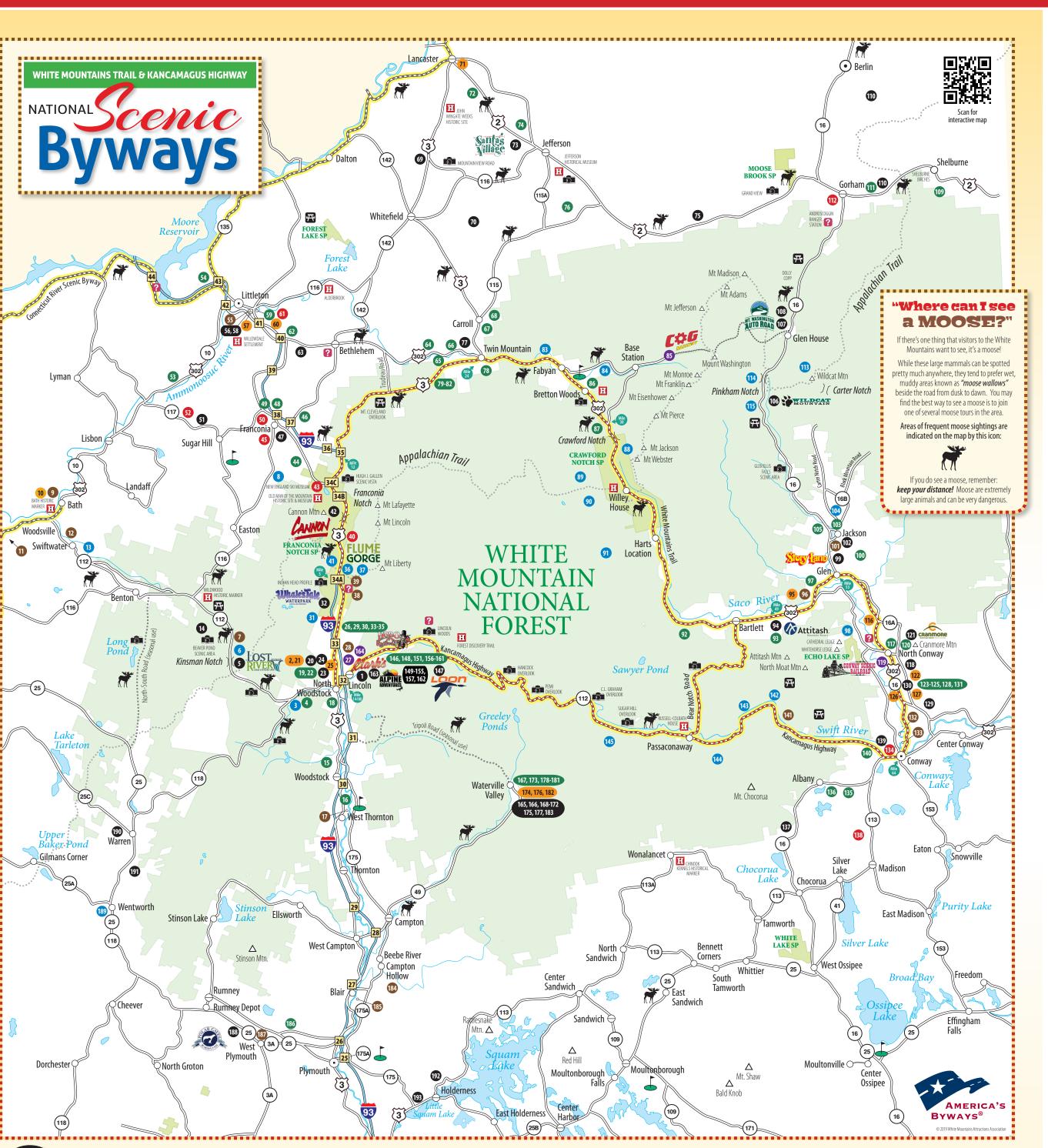
Thayers Inn 111 Main 5t., Littleton 603-444-6469 thayersinn.com

Ittletonareachamber.com 👔 58 Littleton Area Chamber of Commerce 107 Main 5t., Littleton 603-444-6561 Chutters 43 Main 5t., Littleton 603-444-5787 chutters.com **56 Schilling Beer Company** 18 Mill St., Littleton 603-444-4800 schillingbeer.com 55 Littleton Bridge 300' (2004) Off Main 5t next to Littleton Grist Mill crazyhorsenh.com 54 Crazy Horse Campground 788 Hilltop Road, Littleton 800-639-4107 53 Littleton/Lisbon KOA Campground 2154 Rte. 302, Lisbon 603-5325; 800-562-5836 Sec Sugar Hill Historical Museum Rte. 117, Sugar Hill 603-823-5336 51 Polly's Pancake Parlor 672 Rte. 117, Sugar Hill 603-823-5575 pollyspancakeparlor.com 50 Franconia Iron Works Rte. 18, Franconia 603-823-5000 moo.ceniares.com 49 Franconia Notch Vacations 287 Main 5t., Franconia 603-823-8507; 800-247-5356 **88 Best Western White Mountain Resort** 8/Wallace Hill Rd., Franconia 603-823-/42. franconianotch.org 47 Franconia Chamber of Commerce 321 Main 5t., Franconia 603-823-5661 46 Franconia Notch Guest House 484 Forest Hill Rd., Franconia 603-823-0088 45 The Frost Place Ridge Rd., Franconia 603-823-5510 frostplace.org 44 Mittersill Alpine Resort 193 Mittersill Rd., Franconia 603-523-5517 TTTT-528-800 inconeid Trawway, Franconia Mext to Cannon Aerial Trawway, Franconia 44 Seed Man of the Mountain Museum At the tram base & The Mew England Cannon Aerial Tramway 193 Exit 348, Franconia Motch, Franconia 603-823-8800 cannonmt.com 🗠 🔯 🐧 🐧 🕉 The Basin In Franconia Motch, north of the Flume Gorge 40 Boise Rock In Franconia Motch (only accessible from northbound side of the highway). 39 Sentinel Pine Bridge 61' (1939) Rt. 3, in the Flume Gorge, Franconia Motch. 📆 💲 38 Flume Bridge 50' (1871) Rt. 3 in the Flume Gorge, Franconia Notch 👩 💲 \$ Naslanche Falls Rte. 3, Franconia Motch, in the Flume Gorge Flume Gorge 851 Daniel Webster Hwy. / Rite. 3, Franconia Notch, Lincoln 603-745-8391
flumegorge.com 💲 🥽 🕛 🗂 🧖 😯 :noigor sint ni lint ont ran no nO

CONTINUE THE TOUR: continue on Rte. 3N to Twin Mountain. New England Main Street, shopping and numerous restaurants. H. Porter, author of Pollyanna; the town boasts a charming classic mountain views. You may also visit Littleton, birthplace of Eleanor villages of Franconia and Sugar Hill, known for their beautiful SIDE TRIP: you may choose to continue north on I-93 to the Traveling north again on I-93, bear right at Exit 35 onto Rte. 3



Explore the White Mountains Trail—one of America's most spectacular scenic drives!



and Mt. Washington. A bit farther on (62.8) is a side road to the Saco Covered Bridge; the bridge can be seen from Rte. 16 (63.4). At the junction of Routes 16 and 113 (63.6), bear right and go through the lights south through Conway Village, past the Conway Village Information Center (64.1), and over the railroad tracks. Turn right at the light onto Rte. 112, the Kancamagus Highway (64.4). On or near the Trail in this region

116 Ragged Mountain Equipment 279 White Mountain Highway, Intervale 603-356-3042 raggedmountain.com

117 Stonehurst Manor 3351 White Mountain Hwy., North Conway 603-356-3113 stonehurst.com 🔄 🕕

118 Weather Discovery Center 2779 White Mountain Hwy North Conway 603-356-2137

119 Conway Scenic Railroad 38 Norcross Circle / Rte. 16 & 302, North Conway 603-356-5251; 800-232-5251 conwayscenic.com 🖎 📵 🕦 👸

120 Cranmore Inn Bed & Breakfast 80 Kearsarge St., North Conway 603-356-5502

121 Cranmore Mountain Resort 1 Skimobile Rd., North Conway 603-356-5544; 800-SUN-N-SKI cranmore.com 🔷 🛂 🕕 💍 🖇

122 Bayarian Chocolate Haus 2483 White Mountain Highway, North Conway 603-356-2663 bavarianchocolatehaus.com 🚹 🕦

123 Old Red Inn and Cottages 2406 White Mountain Hwy./Rte. 16, North Conway 603-356-2642;

124 Comfort Inn & Suites / North Conway 2001 White Mountain Hwy., North Conway

603-356-8811; 866-647-8483 northconwaycomfortinn.com 🔄 📧 **125 Golden Gables Inn** 1814 White Mountain Hwy., North Conway 603-356-2878

goldengablesinn.com **126 The Christmas Loft** 2028 White Mountain Hwy., North Conway 603-356-5253

christmasloft.com 127 Settlers Green non Court, North Conway 603-356-7031

settlersgreen.com 🚹 🕕 **128 Quality Inn** 1567 White Mountain Hwy, North Conway 603-356-5486; 800-634-2383

129 Mystery NH 32 Mountain Valley Rd., North Conway 603-730-5009 mysterynh.com

130 Saco River Tubing Center 558 White Mountain Hwy., Conway 603-447-4275 sacorivertubing.com REC **131 Merrill Farm Inn** 428 White Mountain Hwy, NH-16, North Conway 603-447-3866

merrillfarminn.com 🔄 🚻

132 Swift River Bridge 129' (1870) ½ mile no. of NH 16; Conway Village

133 Saco River Bridge 2-span, 225' (1890) ¼ mi. north of NH 16 at Conway Village 134 Eastman Lord House Museum Conway

135 Tanglewood Motel & Cottages 1681 NH-16, Conway 603-447-5932; 866-826-4539

136 Sunny Brook Cottages 1901 Rte. 16. Albany 603-447-3922 sunnybrookcottages.com

137 Monkey Trunks Zipline Park 1853 Chocorua Mountain Hwy., Chocorua 603-367-4427

138 The Madison Boulder Rte. 113, Madison

MILE 64-100 THE KANCAMAGUS HIGHWAY; CONWAY TO LINCOLN

One of the most spectacular sections of the White Mountains Trail is the Kancamagus Highway (a National Scenic Byway). "The Kanc" runs for 34.5 miles from Conway in the east to Lincoln in the west, traversing the White Mountain National Forest, crossing the flank of Mt. Kancamagus, and climbing to nearly 3,000 feet and providing dramatic views on the way. Along its length are hiking trails, federally designated Scenic Areas, and numerous stunning overlooks. For more information about the highway, stop at the Saco Ranger Station (64.5).

The highway was named for an early Indian Chief of the Penacook Confederacy, Kancamagus, who tried to keep the peace between his people and the settlers, with little success. In the early 1690's the Confederacy tribes scattered, and Kancamagus and his followers moved on, either to northern New Hampshire or Canada.

Passaconaway, grandfather of Kancamagus united more than 17 central New England Indian tribes into the Penacook Confederacy in 1627; the rich flat land 12 miles from Conway is named for him. This community was first settled about 1790. Today the Russell-Colbath House is the only remaining 19th century homestead in the area, and is open as an historic home and US Forest Service Information Center.

There are campgrounds along the Kancamagus, including one by the Albany Covered Bridge (70.6), which also has displays about building covered bridges; wonderful places to swim such as Frog Rock Swimming Hole (66.6), Lower Falls Scenic Area (71.3) and Rocky Gorge (73.1), and waterfalls to visit, such as Champney Falls (75.0), and Sabbaday Falls (79.9). At the Russell-Colbath House Historic Site (77.1), see how 19th century settlers lived, and explore the Rail n' River nature trail. Just past the historic site is a major moose wallow (77.7). followed by Jigger Johnson Campground (78.7), Sabbaday Falls, the Sugar Hill scenic overlook (81.9), and Lily Pond (83.8).

For the next few miles there are numerous scenic overlooks (begin ning at 85.1), including the C.L. Graham Wangan Ground scenic overlook (86.3) and those with views of the Pemigewasset (86.7), the Osceola Range (88.5), and Mt. Hancock (89.1). The views are due in part to the fact that you've reached the crest of the Kancamagus Pass (86.5), with its 2,855 foot elevation. From here, the road descends past the Greeley Ponds trailhead (90.0), Otter Rocks rest area (91.5) and Lincoln Woods trailhead (94.6), a rest area with information provided by the US Forest Service.

At the opposite end of the Kancamagus—near where this tour begins is the Lincoln-Woodstock area, a major summer resort from as early as 1870. Today it is a busy resort area year round whose appeal is easy to see. Golfers, tennis players, bicyclists and hikers find ample opportunity to enjoy their favorite sports, as will anglers, kayakers and motorsports fans. The area is also known for its fine little shops and

Lincoln offers easy access to the National Forest, as well as many quality family attractions, including *Loon Mountain Resort* (97.1) with its gondola, Zipline over the river, glacial caves, mountain biking, hiking, climbing walls, and more.

Located on Main Street, Alpine Adventures (99) offers high-flying fun for altitude enthusiasts at the "Thrillsville" Aerial Fun Park as well as year-round Zipline and Off-Road Tour adventures. Also on Main Street, it's all aboard at the *Hobo Railroad* (99.6). The round trip train excursions cross back and forth along the Pemigewasset River, offering a variety of open vistas along the way. Most trips are narrated and a car attendant serves Hobo Picnic Lunches and ice cream. The station Gift Shop offers a good selection of gifts for the whole family—especially



the railroad enthusiast. Also a hit with train lovers is the Cafe Lafayette Dinner Train, which starts its nearly 2½ hour route in North Woodstock

Lincoln's diverse past as both a vacation and manufacturing center is evident throughout the town: the former J.E. Henry paper mill today houses stores, restaurants and a resort.

SIDE TRIP: Turn south on Interstate 93 to find *Polar Caves Park* along Rte. 25 in Rumney, with its boulder caves, beautiful walkways and exotic birds. It's a favorite of young and old.

On or near the Trail in this region:

139 Saco Ranger Station Rte. 112, Conway 🛜

140 Kancamagus Swift River Inn 1316 Kancamagus Hwy., Albany 603-447-2332

141 Albany Bridge 120' (1858) north of Kancamagus Hwy. in Albany, 6 mi. west of Conway

142 Lower Falls Between Conway & Passaconaway on Kancamagus Hwy

143 Rocky Gorge Further west than Lower Falls on Kancamagus Hwy

144 Champney Falls 3.8 mi. trail. 10 mi. west of Conway on Kancamagus Highway **145 Sabbaday Falls** .3 mi. trail. On Kancamagus Hwy., west of Passaconaway CG

146 Village of Loon Mountain Resort 72 Loon Village Rd., Lincoln 603-745-3401

147 Loon Mountain Resort 60 Loon Mtn. Rd. / Kancamagus Hwy., Lincoln 603-745-8111; 800-229-LOON (5666) loonmtn.com 🖎 🔀 🕕 🐧

148 Mountain Club on Loon 90 Loon Mountain Rd., Lincoln 603-745-2244; 800-229-7829 mtnclub.com 🔄 🕕 REC

149 The Black Diamond Pub 90 Loon Mountain Rd., Lincoln 603-745-2244

mtnclub.com/dining/the-black-diamond-pub (1) REC 🔄

150 Viaggio Spa & Wellness Center 90 Loon Mountain Rd., Lincoln 603-745-2244 mtnclub.com/spa-and-wellness-center **151 Kancamagus Lodge** Rte. 112, Lincoln 603-745-3365 kancamaguslodge.com

152 Pub 32 264 Main St., Depot Plaza, Lincoln 603-745-3231 pub32nh.com

153 Daydreams Hair & Nail Studio 264 Main St., Depot Plaza, Lincoln 603-745-8200

daydreamshairandnailstudio.com **154 Aloto Gelato** 264 Main St., Depot Plaza, Lincoln 603-745-2055

155 Black Mtn. Burger Co. 264 Main St., Depot Plaza, Lincoln 603-745-3444

156 Loon Reservation Service, Inc. 264 Main St. #12, Lincoln 603-745-5666; 800-745-5666 loonres.com

157 Gordi's Fish & Steakhouse 260 Main St., Depot Plaza, Lincoln 603-745-6635

158 The Lodge at Lincoln Station 36 Lodge Rd, Lincoln 603-745-3441; 800-654-6188

160 Rivergreen Resort 48 Cooper Memorial Dr., Lincoln 603-745-2450; 888-784-7829

161 RiverWalk Resort at Loon Mountain 22 South Mountain Dr., Lincoln 603-745-7500

Riverwalkresortatloon.com 🔄 🕕 REC 162 Seven Birches Winery 22 South Mountain Drive, Lincoln 603-745-7550

venbirches.com 🕕 📧 👬

163 Alpine Adventures 41 Main Street, Lincoln 603-745-9911 alpinezipline.com

164 Hobo Railroad 64 Railroad St., Rte. 112, Lincoln 603-745-2135 hoborr.com

165 The Margaret & H.A. Rey Center 13 Noon Peak Road, Waterville Valley

166 Roper Real Estate 8 Davos Way, Waterville Valley 603-236-3636 roperre.com

167 Golden Eagle Lodge 28 Packards Road, Waterville Valley 603-236-4600 goldeneaglelodge.com 🛌

168 Coyote Grill 98 Valley Rd., Waterville Valley 603-236-4919 wildcoyotegrill.com

170 Waterville Valley Realty 41 Valley Road, Waterville Valley 603-236-8333 wvnh.com 171 Olde Waterville Pizza Company Town Square, Waterville Valley 603-236-3663

172 Waterville Valley Adventure Center 33 Village Road #3, Waterville Valley

173 Town Square Condo Hotel 33 Village Rd., Waterville Valley 603-236-8175

174 Dreams & Visions Gift Shop Town Square Village Road, Waterville Valley 603-236-4544 shopwatervillevalley.com

shopwatervillevalley.com 1 176 The Bookmonger & Toad Hall Toys Town Square Village Road, Waterville Valley

603–236–4544 shopwatervillevalley.com 177 Legends 1291 Sports Bar Town Square, Waterville Valley-603-236-5678 **178 Black Bear Lodge** 23 Black Bear Rd., Waterville Valley 603-236-4501; 800-349-2327

179 Silver Fox Inn 70 Packard's Rd., Waterville Valley 603-236-3699 silverfoxinn.com

180 The Valley Inn 63 Tecumseh Road, Waterville Valley 603-236-8425 valleyinn.com **181 Village Condominium** 8 Davos Way, Waterville Valley 603-236-8301 villagecondo.com

182 Sport Thoma Town Square, Waterville Valley 603-236-5005 sportthoma.com

183 Waterville Valley Resort 1 Ski Area Road, Waterville Valley 603-236-8311 **184 Bump Bridge** 68' (rebuilt 1972) 1 mi. east of NH 175 at Campton Hollow

185 Blair Bridge 292' (1869) east of US 3, Campton, 2 mi. north of Livermore Falls

186 Fairfield Inn & Suites Plymouth 12 Ridgeview Ln., Plymouth 603-536-0100

187 Smith Millennium Bridge 171' (2001) north of Rte. 25, Smith Bridge Rd., Plymouth **188 Polar Caves Park** 705 Rte. 25 / Tenney Mountain Hwy., Rumney 603-536-1888 polarcaves.com 🔷 们 💍 💲

189 Baker River Waterfall Northeast of Warren, in view of Rte. 118.

190 White Mountains Helicopter 985 NH Rte. 25, Warren 603-823-3358 flywm.com **191 Moose Scoops Ice Cream** 49 Lake Tarleton Rd., Warren 603-764-9134 moosescoopsicecream.com

192 Squam Lakes Natural Science Center 23 Science Center Rd., Holderness 603-968-7194

193 Experience Squam Boating Excursions 895 US Route 3, Holderness 603–968–3990